COUNTY OF SUFFOLK



DEPARTMENT OF ECONOMIC DEVELOPMENT AND PLANNING
DIVISION OF PLANNING AND ENVIRONMENT

COUNCIL ON ENVIRONMENTAL QUALITY

Gloria Russo Chairperson CEQ

NOTICE OF PUBLIC MEETING

Notice is hereby given that the Council on Environmental Quality will convene a regular public meeting at 9:30 a.m. on Wednesday, August 19, 2015 in the Arthur Kunz Library, H. Lee Dennison Building, Fourth Floor, Veterans Memorial Highway, Hauppauge, NY 11788. Pursuant to the Citizens Public Participation Act, all citizens are invited to submit testimony, either orally or in writing at the meeting. Written comments can also be submitted prior to the meeting to the attention of:

Andrew P. Freleng, Chief Planner Council on Environmental Quality Suffolk County Planning Department P.O. Box 6100 Hauppauge, NY 11788 631-853-5191

> Council of Environmental Quality Gloria Russo, Chairperson

COUNTY OF SUFFOLK



DEPARTMENT OF ECONOMIC DEVELOPMENT AND PLANNING DIVISION OF PLANNING AND ENVIRONMENT COUNCIL ON ENVIRONMENTAL QUALITY

Gloria Russo Chairperson CEQ

AGENDA

MEETING NOTIFICATION

Wednesday August 19, 2015 9.30 a.m.

Arthur Kunz Library H. Lee Dennison Bldg. - 4th Floor Veterans Memorial Highway, Hauppauge

All project materials can be found at:

http://www.suffolkcountyny.gov/Departments/Planning/Boards/CouncilonEnvironmentalQuality

Call to Order: Minutes: July 15, 2015 **Correspondence: Public Portion:**

Director's Report:

Historic Trust Docket:

Updates on Housing Program for Historic Trust Sites Updates on Historic Trust Custodial Agreements

Project Review:

Recommended Unlisted Actions:

- A. Proposed Improvements to Suffolk County Sewer District #1 Port Jefferson CP8169, Town of Brookhaven, Village of Port Jefferson
- B. Proposed Sheltair Lease Amendment and Hangar Redevelopment at Suffolk County Francis Gabreski Airport, Town of Southampton

Recommendations for LADS Report:

A. Recommendations for Legislative Resolutions Laid on the Table July 28, 2015

Other Business:

CAC Concerns:

*CAC MEMBERS: The above information has been forwarded to your local Legislators, Supervisors and DEC personnel. Please check with them prior to the meeting to see if they have any comments or concerns regarding these projects that they would like brought to the CEQ's attention.

**CEQ MEMBERS: PLEASE NOTIFY THIS OFFICE AS SOON AS POSSIBLE IF YOU WILL BE UNABLE TO ATTEND.

***FOLLOWING THE MEETING PLEASE LEAVE BEHIND ALL PROJECT MATERIAL THAT YOU DO NOT WANT OR NEED AS WE CAN RECYCLE THESE MATERIALS LATER ON.

COUNTY OF SUFFOLK



DEPARTMENT OF ECONOMIC DEVELOPMENT AND PLANNING
DIVISION OF PLANNING AND ENVIRONMENT

COUNCIL ON ENVIRONMENTAL QUALITY

Gloria Russo Chairperson CEQ

SUFFOLK COUNTY COUNCIL ON ENVIRONMENTAL QUALITY MINUTES

DATE: August 19, 2015 TIME: 9:30 am to 10:35 pm

LOCATION: Arthur Kunz Library

H. Lee Dennison Bldg. – 4th Floor

Veterans Memorial Highway, Hauppauge, New York

PRESENT:

Gloria Russo, Chair James Bagg, Vice-Chair Eva Growney Thomas Gulbransen Hon. Kara Hahn Michael Kaufman Dan Pichney Larry Swanson

ABSENT:

Mary Ann Spencer

CAC REPRESENTATIVES:

Joy Squires

STAFF:

Andrew Freleng, Chief Planner John Corral, Senior Planner Christine DeSalvo, Senior Clerk Typist

GUESTS:

Richard Martin, Director Historic Services, Suffolk County Department of Parks, Recreation and Conservation

Ben Wright, Principal Engineer, Suffolk County Department of Public Works

Tony Ceglio, Airport Manager, Gabreski Airport, Suffolk County Department of Economic Development and Planning

Adam Santiago, Deputy Commissioner, Suffolk County Department of Economic Development and Planning

Andre Bermudez, Industrial Development Assistant, Suffolk County Department of Economic Development and Planning

Bill McShane, VP Business Development, Sheltair

April Converse, Properties, Sheltair

Minutes:

Minutes for the July 15, 2015 CEQ meeting were reviewed and discussed.

A motion was made by Mr. Kaufman to approve the July 15, 2015 minutes. The motion was seconded by Mr. Bagg. Ms. Russo and Mr. Swanson abstained. Motion carried.

Correspondence:

None

Public Portion:

None

Historic Trust Docket:

Director's Report:

Mr. Martin updated the Council on the following:

• Housing Program:

Mr. Martin stated that there is nothing new to report on the housing program and that all of the housing units are occupied.

• Custodial Agreements:

Mr. Martin stated that the Parks Department is still in the process of finalizing a template for the Historic Trust Custodial Agreements. Mr. Martin noted that the template should be completed this month and then the Parks Department can proceed to the new contracts. This will apply for all historic organizations at Suffolk County Park Historic Trust sites.

Mr. Martin also discussed the progress made relating to the restoration of the Homan House in Yaphank. Mr. Martin noted that there has been a three year effort to obtain County funds for the restoration. Last year 300,000 dollars was appropriated and this fall the Parks Department is working to get the bonding approved. In addition, the Yaphank Historic Society is applying for matching funds from the Gardner Foundation. Mr.

Martin noted that with this funding and donated services from the Yaphank Historically Society the Parks Department should be able to complete the restoration.

Mr. Pichney wanted to note that there have been issues with young people loitering at the Meadow Croft Estate after its closure as well as ongoing vandalism. Mr. Martin noted that the Parks Department is looking into getting cameras for the facility and has staff check on the property and repair any vandalism as quickly as possible. In addition, there is a tenant living on the property who does call the police to report problems. After a discussion of the issues and possible solutions Ms. Russo recommended that the CEQ staff draft a letter to the Parks Department and Legislator Hahn noting the issues and possible need for additional Park Police presence.

Recommended Unlisted Actions:

Proposed Improvements to Suffolk County Sewer District #1 - Port Jefferson - CP8169, Town of Brookhaven, Village of Port Jefferson

Mr. Ben Wright, Principal Engineer with the Suffolk County Department of Public Works gave a presentation regarding the improvements to Sewer District #1. The proposed action is for the installation of additional screening to be contained within a new approximately 14 foot by 25 foot building located between an existing Headworks Building and a settling tank at the Suffolk County Sewer District # 1 wastewater treatment facility in Port Jefferson. The additional screening will satisfy high sewage flows and provide redundancy at the wastewater treatment facility.

A motion was made by Mr. Kaufman to recommend that the Improvements to Suffolk County Sewer District #1 – Port Jefferson – CP8169 Project be classified as Unlisted Action with a Negative Declaration. The motion was seconded by Mr. Gulbransen. Motion carried.

Proposed Sheltair Lease Amendment and Hangar Redevelopment at Suffolk County Francis Gabreski Airport, Town of Southampton.

Mr. Anthony Ceglio, Airport Manager for Gabreski Airport gave a presentation regarding the hangar redevelopment and the Sheltair Lease Amendment. The proposed action is for an amendment to the Sheltair Westhampton, LLC (Sheltair) Fixed Base Operator lease at Gabreski Airport and for the demolition of old hangers and an outdated building and the construction of two new hangers with attached office space. The redevelopment would be located in an area that has previously been developed for aviation purposes and is in conformance with the Francis S. Gabreski Airport's adopted 1990 Airport Master Plan Update and the 2008 Airport Master Plan Draft Update.

A motion was made by Mr. Kaufman to recommend the Sheltair Lease Amendment and Hangar Redevelopment at Suffolk County Francis Gabreski Airport Project be classified as Unlisted Action with a Negative Declaration. The motion was seconded by Ms. Growney. Motion carried.

Recommendations for LADS Report:

Recommendations for Legislative Resolutions Laid on the Table July 28, 2015

Mr. Corral noted that the Staff's SEQRA recommendations are listed on the July 28, 2015 LADS report. Mr. Corral noted that IR1660-2015 related to the sale of John J. Foley Nursing Home. Mr. Corral stated that the sale of the Nursing Home had previously been reviewed by CEQ in 2010 and 2012 and the CEQ had recommended that the sale be classified as an Unlisted Action with a Negative Declaration. Mr. Corral noted that its staff recommendation that IR 1660-2015 be classified as an Unlisted Action with a Negative Declaration and that the EAF be updated to reflect the current sale.

Legislator Hahn, provided the CEQ with background information on three of her sponsored resolutions on the July 28, 2015 LADS Report. These resolutions included IR 1564-2015, IR 1606-2015, and IR 1661-2015.

Mr. Bagg made a motion to accept staff recommendations for the July 28, 2015 Legislative Resolutions. The motion was seconded by Ms. Growney. Motion carried.

Other Business:

Ms. Russo noted that this is Mr. Bagg's, last meeting. Ms. Russo thanked him for his contributions to the Council and noted that his knowledge and participation on the Council has been invaluable. The Council wished him all the best in his new endeavors and informed him that he will be sorely missed.

Mr. Kaufman noted that Sarah Lansdale, Director of Planning, wanted to invite any of the Council members who were interested to join her on Thursday, August 20, 2015 at Laura Court in Nesconset for the installation of a new demonstration septic system.

CAC Concerns:

None

Meeting Adjourned

SUFFOLK COUNTY SHORT ENVIRONMENTAL ASSESSMENT FORM

6 NYCRR Part 617

State Environmental Quality Review

<u>Instructions</u>: The applicant or project sponsor is responsible for the completion of Part 1. Responses become part of the application for approval or funding, are subject to public review and may be subject to further verification. Complete Part 1 based on information currently available. If additional research or investigation would be needed to fully respond to any item, please answer as thoroughly as possible based on current available information.

Complete all items in Part 1. You may also provide any additional information which you believe will be needed by or useful to the lead agency; attach additional pages as necessary to supplement any item.

Part 1 – Project and Sponsor Information

Name of Action/Project: CP 8169 - SD 1 - Port Jefferson - Improvements					
Project Location (include map): SCSD # 1 - F	Project Location (include map): SCSD # 1 - Port Jefferson WWTP, Beach Street, Port Jefferson				
Brief Description of Proposed Action (include Construct screen building (14' x 25') between			nental resour	ces that may be affected):	
Name of Applicant/Project Sponsor: Suffolk Works	County Depart	ment of Public	Email:	t@suffolkcountyny.gov	
WOIKS				e #: (631) 852-4184	
Address: 335 Yaphank Avenue					
City/P.O.: Yaphank		State: NY		Zip Code: 11980	
1. Does the proposed action only involve the legislative adoption of a plan, local law, ordinance, administrative rule or regulation? If Yes, attach a narrative description of the intent of the proposed action and the environmental resources that may be affected in the municipality and proceed to Part 2. If No, continue to question 2.					
2. Does the proposed action require a permit, approval or funding from any other governmental agency? If Yes, list agency(s) name and permit or approval: Recieved SPDES Permit from NYSDEC Yes ☑ No ☐			Yes ⊠ No □		
3a. Total acreage of the site of the proposed a	ction: 5.47				
3b. Total acreage to be physically disturbed: .	.008				
3c. Total acreage (project site and contiguous			by the application	ant or project sponsor: 5.47	
4. Check all land uses that occur on, adjoining Urban ☐ Forest ☐ Aquatic ☐ Aquatic	ng and near the Parkland Commercia	Agric	ulture ential (suburba	☐ Rural (non- agriculture) an) ☑ Other: wastewater treatment facility	

5a. Is the proposed action a permitted use under the zoning regulations?	Yes No N/A
5b. Is the proposed action consistent with an adopted comprehensive plan?	Yes No No N/A
6. Is the proposed action consistent with the predominant character of the existing built or natural landscape?	Yes No N/A
7. Is the site of the proposed action located in, or adjoining a state listed Critical	
Environmental Area (CEA)?	🗆 🗖
If Yes, identify CEA:	Yes ☐ No ⊠
8a. Will the proposed action result in a substantial increase in traffic above present levels?	Yes □ No ⊠
8b. Are public transportation services available at or near the site of the proposed action?	Yes □ No ⊠
8c. Are any pedestrian accommodations or bicycle routes available on or near the site of the proposed action?	Yes □ No ⊠
9. Does the proposed action meet or exceed the state energy code requirements?	
If the proposed action will exceed requirements, describe design features and	Was D No D N/A D
technologies:	Yes No No N/A
10. Will the proposed action connect to an existing public/private water supply?	
If Yes , does the existing system have capacity to provide service?	
Yes No No	Yes No No N/A
If No, describe method for providing potable water:	
Project is on site connected to water supply	
11. Will the proposed action connect to existing wastewater utilities?	
If Yes, does the existing system have capacity to provide service?	
Yes No No	Yes No No N/A
If No, describe method for providing wastewater treatment:	
Project is part of a wastewater treatment plant	
12a. Does the site contain a structure that is listed on either the State or National Register of	Vag 🗆 Na 🖂
Historic Places or dedicated to the Suffolk County Historic Trust?	Yes No No
12b. Is the proposed action located in an archeological sensitive area?	Yes 🗌 No 🖂
13a. Does any portion of the site of the proposed action, or lands adjoining the proposed	
action, contain wetlands or other waterbodies regulated by a federal, state or local agency?	Yes 🗌 No 🖂
ugeneg.	

13b. Would the proposed action physically alter, or encroach into, any existing wetland or waterbody?	Yes ☐ No ⊠		
If Yes, identify the wetland or waterbody and extent of alterations in square feet or			
acres:			
14. Identify the typical habitat types that occur on, or are likely to be found on the project site Shoreline Forest Agricultural/grasslands Wetland Urban Suburban	(check all that apply): Early/mid-successional		
15. Does the site of the proposed action contain any species of animal or associated habitats,	Yes □ No ⊠		
listed by the State or Federal government as threatened or endangered? 16. Is the project site located in the 100 year flood plain?	Yes No No		
17. Will the proposed action create storm water discharge, either from point or non-point	TCS NO		
sources?			
If Yes, a. Will storm water discharges flow to adjacent properties? Yes □ No □			
b. Will storm water discharges be directed to established conveyance systems (runoff and storm drains)? Yes □ No □			
If Yes, describe:			
18. Does the proposed action include construction or other activities that result in the impoundment of water or other liquids (e.g. retention pond, waste lagoon, dam)?			
If Yes, explain size and purpose:	Yes ☐ No ⊠		
19. Has the site of the proposed action or an adjoining property been the location of an active or closed solid waste management facility?			
If Yes, describe:	Yes ☐ No ⊠		
If Yes, describe:			
20. Has the site of the proposed action or an adjoining property been the subject of remediation (ongoing or completed) for hazardous waste?			
If Yes, describe:	Yes ☐ No ⊠		
n res, describe.			
I AFFIRM THAT THE INFORMATION PROVIDED ABOVE IS TRUE AND ACCURA MY KNOWLEDGE	TE TO THE BEST OF		
Applicant/Sponsor Name: Ben Wright	Date: 07/21/2015		
Signature:			

SUFFOLK COUNTY SHORT ENVIRONMENTAL ASSESSMENT FORM

6 NYCRR Part 617

State Environmental Quality Review

Part 2 – Impact Assessment (To be completed by Lead Agency)

		No, or small impact	Moderate to large
		may occur	impact may occur
1.	Will the proposed action create a material conflict with an adopted		
	land use plan or zoning regulations?		
2.	Will the proposed action result in a change in the use or intensity		
	of use of land?		
3.	Will the proposed action impair the character or quality of the		
	existing community?		
4.	Will the proposed action have an impact on the environmental		
	characteristics that caused the establishment of a Critical		
	Environmental Area (CEA)?		
5.	Will the proposed action result in an adverse change in the existing		
	level of traffic or affect existing infrastructure for mass transit,		
	biking or walkway?	_	_
6.	Will the proposed action cause an increase in the use of energy and		
	fail to incorporate reasonably available energy conservation or		
	renewable energy opportunities?		
7.	Will the proposed action impact existing public/private water		
	supplies?		
8.	Will the proposed action impact existing public/private wastewater		
	treatment utilities?		
9.	Will the proposed action impair the character or quality of		
	important historic, archaeological, architectural or aesthetic		
	resources?		
10.	Will the proposed action result in an adverse change to natural		
	resources (e.g., wetlands, waterbodies, groundwater, air quality,		
	flora and fauna)?		_
11.	Will the proposed action result in an increase in the potential for		
	erosion, flooding or drainage problems?		
12.	Will the proposed action create a hazard to environmental		
	resources or human health?		

SUFFOLK COUNTY SHORT ENVIRONMENTAL ASSESSMENT FORM

6 NYCRR Part 617

State Environmental Quality Review

Part 3 – Determination of Significance

Signature of Responsible Officer in Lead Agency

The Lead Agency is responsible for the completion of Part 3. For every question in Part 2 that was answered "moderate to large impact may occur", or if there is a need to explain why a particular element of the proposed action may or will not result in a significant adverse environmental impact, please complete Part 3. Part 3 should, in sufficient detail, identify the impact, including any measures or design elements that have been included by the project sponsor to avoid or reduce impacts. Part 3 should also explain how the lead agency determined that the impact may or will not be significant. Each potential impact should be assessed considering its setting, probability of occurring, duration, irreversibility, geographic scope and magnitude. Also consider the potential for short-term, long-term and cumulative impacts. Attach additional pages as necessary. Check this box if you have determined, based on the information and analysis above, and any supporting documentation that the proposed action may result in one or more potentially large or significant adverse impacts and an environmental impact statement is required. (Positive Declaration) Check this box if you have determined, based on the information and analysis above, and any supporting documentation that the proposed action will not result in any significant adverse environmental impacts. (Negative Declaration) Name of Lead Agency Date Print or Type Name of Responsible Officer in Lead Agency Title of Responsible Officer

Signature of Preparer (if different from Responsible Officer)

SUFFOLK COUNTY ENVIRONMENTAL ASSESSMENT FORM (EAF)

<u>Instructions:</u> This document is designed to assist in determining whether the action proposed may have a significant effect on the environment. Please complete the entire Data Sheet. Include as much information as possible such as feasibility studies, design reports, etc. Attach additional sheets if necessary. Mark irrelevant questions N.A., not applicable.

A. General Information:

1. Name of Project:

Sheltair Lease Amendment and Hangar Redevelopment

2. Location of Project: (specify Town, Village or Hamlet and include project location map on next page.)

Suffolk County Francis Gabreski Airport

Street Address:

Old Riverhead Road (CR 31), Westhampton, Town of Southampton, N.Y.

Name of property or waterway:

Suffolk County Airport

- 3. Maps of Property and Project: Attach relevant available maps, including a location map (note: use road map, Hagstrom Atlas, U.S.G.S. topo map, tax map or equivalent) and preliminary site plans showing orientation, scale, buildings, roads, landmarks, drainage systems, areas to be altered by project, etc.
- 4. Type of Project: (check one) New X Expansion
- 5. Capital Program: (specify) Item # N/A Date Adopted Amount\$
- 6. General Description of Project Including its Purpose (attach relevant design reports, plans etc.): To construct (2) new aircraft hangars that will replace the existing buildings that are beyond their useful life. The purpose of this redevelopment is to meet the existing demand of current users of the airport for aircraft parking and office needs.

In 1943, the United States government built the airport for use as an Air Force Base during World War II. After the war it was given to Suffolk County, but it was reclaimed in 1951 for the Korean War National Emergency. In 1960, it was leased by the US Air Force for an Air Defense Command (ADC) base that served as home to the 52nd Fighter Wing from 1963 through 1968. The base was deactivated in 1969 and released back to Suffolk County.

On July 12th, 1972, the federal government, acting by and through the General Services Administration, signed a "Quitclaim Deed" with the County of Suffolk, which conveyed the former Air Base property to the County "for the development, improvement and operation and maintenance of the airport" under the oversight of the FAA. The covenant and restrictions are enforceable through a reverter clause contained in the deed.

The following excerpts were extracted from the Airport Compliance Handbook (Order 5190.6A) which is used by the Federal Aviation Administration (FAA) to determine and enforce compliance with the terms and conditions of surplus property transfers and grant obligations - both of which apply to Gabreski Airport.

Section 1-3 - BACKGROUND OF AIRPORT OBLIGATIONS. The Federal Aviation Act of 1958 and the Civil Aeronautics Act of 1938 which preceded it charges the Administrator with broad responsibilities for the regulation of air commerce in the interests of safety and national defense and for the promotion, encouragement, and development of civil aeronautics. Under these broad powers the FAA seeks to achieve safety and efficiency of the total airspace system through direct regulation of airman, aircraft, and the airspace. The Federal interest in promoting civil aviation has been augmented by various legislative actions, which authorize programs for granting property, funds, and other assistance to local communities for the development of airport facilities. In each program the recipient assumes certain obligations, either by contract or by restrictive covenants in property deeds, to maintain and operate its airport facilities safely and efficiently and in accordance with specified conditions. Commitments assumed by airport owners in deeds or grant agreements have been generally successful in maintaining a high degree of safety and efficiency in airport design, construction, operation and maintenance. The Airports Compliance Program embraces the policy and guidelines of the FAA for monitoring the performance of airport owners under its obligations to the Federal Government.

Section 1-5 - **AUTHORITY.** Responsibility to ensure compliance with airport owner obligations is vested in, or imposed on, the FAA by law or through FAA contractual authority.

a. Surplus Property Transfers. Surplus property instruments of transfer were, and are, issued by the War Assets Administration (WAA) and its successor, the General Services Administration (GSA). However, Public Law (P.L.) 81-311 specifically imposes upon FAA the sole responsibility for determining and enforcing compliance with the terms and conditions of all instruments of transfer by which surplus airport property is or has been conveyed to non-Federal public agencies pursuant to the Surplus Property Act of 1944.

Section 4-13 - The owner of any airport developed with Federal grant assistance is required to operate it for the use and benefit of the public and to make it available to all types, kinds and classes of aeronautical activity on fair and reasonable terms and without unjust discrimination. A parallel obligation is implicit in the terms of conveyance of Federal property for airport purposes under the Surplus Property Act. Land transfers under Section 16, Section 23, or Section 516 are authorized by the same statutes and for the same purposes as grants under FAAP, ADAP, and AIP and the same obligations will apply.

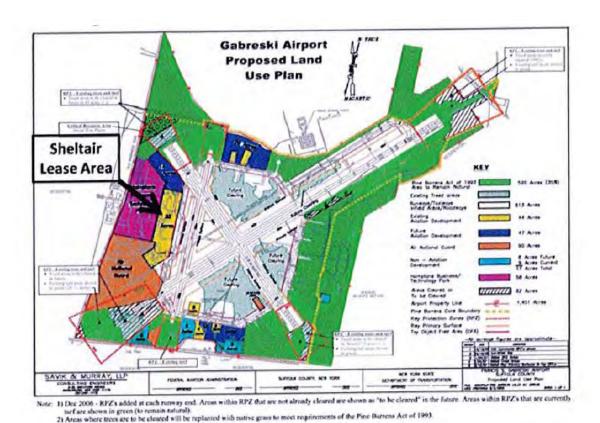
4-15 - The prime obligation of the owner of a federally assisted airport is to operate it for the use and benefit of the public. The public benefit is not assured merely by keeping the runways open to all classes of users. While the owner is not required to construct hangars and terminal facilities, it has the obligation to make available suitable areas or space on reasonable terms to those who are willing and otherwise qualified to offer flight services to the public (i.e., air carrier, air taxi, charter, flight training, crop dusting, etc.) or support services (i.e., fuel, storage, tie down, flight line maintenance, etc.) to aircraft operators.

In 1990, after two initial studies in 1971 and 1980, the Suffolk Legislature and County Executive in Resolution No. 1145-1990 approved the **Airport Study and Master PLAN** as

being in "the County's best interest." That plan provides the policy and guideline for determining short range needs as well as the consideration of long range forecasts for the future use and development at the Suffolk County Airport, including existing and potential use of the airport for aviation purposes, Air National Guard purposes and industrial purposes. It further specifies that the primary purpose of the County's airport property is aviation, with its essential operating surfaces such as runways and taxiways, to provide maximum operational efficiency and safety. The plan further states that the itinerant aircraft apron will need to be expanded beyond its present parking capacity on the flight line in order to meet forecast demands.

The current proposed action is for an amendment to the Sheltair Westhampton, LLC (Sheltair) Fixed Based Operator (FBO) lease at Gabreski Airport. In late 2013, Sheltair acquired the assets and business of the Malloy Air East FBO. Sheltair wishes to upgrade the aging facility including demolition of old hangars, construction of new hangars, restoration of Hangar C, and upgrades to the coffee shop. All property considered in the lease amendment has been previously developed for aviation purposes. It is in conformance with the Airport Layout Plan and Proposed Airport Land Use Plan.

In addition, height of the installation will conform to FAR Part 77 and consider the Air Traffic Control Tower line of sight.



7. Project Status: (check if begun)

		<u>Start</u>	Completion
	PROPOSAL	2014	2015
X	AIRPORT STUDY & MASTER PLAN	1989	1990
X	PRELIMINARY PROJECT PLANNING	2015	2016
	FINAL PLANS: SPECS	2015	2016
X	SITE ACQUISITION FROM THE FAA	1969	1972
	CONSTRUCTION	2016	2023
	OTHER		

8. Departments Involved:

NAME AND ADDRESS OF ORGANIZATION PERFORMING DESIGN & CONSTRUCTION	NAME AND ADDRESS OF INITIATING DEPT. (If different)
Name: Gaddis Wind Associates	Suffolk County Department of Economic Development & Planning
Street/P.O.: 90-B Raynor Ave.	100 Veterans Memorial Highway
City, State: Ronkonkoma, NY	Hauppauge, N.Y.
Zip: 11779	11788
Contact Person:	
Business Phone	

B. Project Description

1. Scale of Project:

a. Total contiguous acres now owned (by Suffolk County) at the airport site:	1,451 acres	
Total area of the airport site currently developed at the airport:	356 acres	
Total area of the airport site in vegetation (woods and grass)	1,095 acres	
b. Acreage to be acquired: Acreage of lease site: Presently 16.356	None Total to be added to existing 6.747	
c. Developed acreage of lease site now: Developed acreage at completion of project: Developed acreage ultimately	22.981 acres 22.981 acres 22.981 acres	
d. Lease site acreage of vegetation or cover to be removed:	.66 acres	

e. Lease site acreage to remain undeveloped:	0 acres	
f. Building gross floor area now: Building gross floor area proposed:	83,158 sq. ft. 1.91 acres 111,639 sq. ft. 2.56 acres	
g. Height of tallest structure on lease site now: Height of tallest structure proposed on lease site:	39 feet 39 feet	
h. Proposed Building use (if any):	Hangar and office for aircraft parking and administrative.	
i. Off-street parking spaces on lease site now: Off-street parking spaces proposed:	168 number 223 number	
Current vehicle trips/hr. Max. vehicle trips/hr. when operational: Current airplane trips/Day/Week/Month Max. airplane trips/Day/Week/Month at completion of project:	1.3 trips/hr. 1.7 trips/hr. 13 / 91 / 395 day/week/month 14 / 98 / 426 day/week/month	
k. Roads on lease site now:	N/A length acres	
New road construction or reconstruction	N/A length acres	
m. Will project result in an increase in energy use? If yes, indicate type(s):	Yes, Electric / Gas	
n. Will project require storage of liquid fuels and chemicals? If yes, describe substances and amounts to be stored:	Existing 2 - 20,000 Jet 2 - 12,000 Jet 1 - 4,000 AvGas 1 - 6,000 AvGas	

2. Project Schedule:

a. Is project single or multi-phase?	Multi-Phase
b. If multi-phase, how many phases?	2
c. Total construction time (months)	60

3. Wastes and Pollutants Generated During Project Construction and Operation:

	Components	Quantity	Mode of Disposal
a. Sanitary Sewage	Sanitary Waste	1,600 GPD	Airport Sewer System
b. Liquid industrial waste	N/A		

c. Toxic chemicals	N/A		
d. Pesticides or herbicides	N/A		
e. Solid wastes	Domestic Waste	Less than 15 cy/week	Private Carter
f. Clearing or demolition debris	Bldg. Materials		Private Carter
g. Spoil disposal or sedimentation	N/A		
h. Atmospheric emissions	N/A		
i. Surface water runoff	N/A		
j. Noise exceeding ambient	Aircraft Noise	Existing Flights	To the Air - see Part III
k. Odors exceeding 1hr/day	N/A		
1. Other (specify)	N/A		

4. Does Project Involve Any:

Grading Cut/Fill; List amounts.	Lease area will remain close to existing grade therefore, cut and fill will be zero
Dredging; List max. depth, length & width.	N/A
Spoil Area; List amount.	N/A
Bulkheading; List length.	N/A
Dewatering; List g.p.m. & period of time.	N/A

5. Indicate Sources of Utilities:

Water	Suffolk County Water Authority
Electricity	PSEG
Gas	PSEG
Other (please specify)	Verizon

6. Total Water Usage:

Gallons per Day 1,600 from new hangars
If water supply is from wells, indicate pumping capacity in gallons per minute N/A.

C. Project Lease Area Description/Existing Conditions:

1. Acreage of Physical Characteristics of Project Area:	Presently	After Completion
Meadow, field, scrub growth	0	0
Wooded	0	0
Agricultural	0	0
Freshwater wetland	0	0
Tidal wetlands	0	0
Surface waters	0	0
Cleared, graded or filled land	2.69 acres	3.36 acres
Paved areas (roads, parking, etc.)	18.21 acres	16.88 acres
Buildings (List number and sq. ft.)	7 (86,712 sq. ft.)	5 (116,873 sq. ft.)
Other (please specify)	7,636 sq. ft.	7,636 sq. ft.
TOTAL	22.981 acres	22.981 acres
3. Lakes, Ponds, Wetland areas within or contiguous to size(s) in acres) None	o project area: (Pleas	se list name(s) and
None 4. a. Are there <u>natural drainage channels</u> on the project s	site?yesXno)
b. How far is project area from freshwater wetlands, t	idal wetlands or surfa	ace waters?
4,500 ft. to the headwaters and wetlands of Aspatuck the Quogue Wildlife wetlands and ponds to the east.	Creek to the south	and 6,000 ft. to
5. Is the Project area within the 100 yr. Flood plain?	yes X	no
6. Depth to the water table: at surface0-3 ft3-8	ft8-16 ft <u>X</u> 16	ft > 40 ft
7. Predominant soil type (s) on project site as identified 1975: (Include soils map of site.)	in the Soil Survey o	-
Cub, Caber and Plymouth Sands		
8. General character of the land: Generally uniform slop	e X Generally un	even and rolling or

irregular_____. (Include topographic map of site.)

9. Approximate percentage of proposed project site with slogreater%.	opes: 0-10% <u>X</u> _10-15%or
10. Any unique or unusual land forms on the project site? (i.e eskers, other geological formations):	e. cliffs, dunes, kettle holes,
None	
11. Describe the predominant vegetation types on the site:	
Grass and Landscaping	
Stuss was zumustuping	
12. Describe the predominant wildlife on the site:	
Various Bird Species, Fox, Rabbits, and Ground Hogs	
13. Does project site contain any species of plant or animal liendangered? yes X no; if yes, give source and identify expression of the second	
14. Is project contiguous to, or does it contain a building paleontological importance? yes X no. Explain.	or site of historic, pre-historic or
15. List the specific activities now occurring at project location	on (ie. hunting, fishing, hiking etc.)
Aviation	
16. Is the project site presently used by the community or recreation area?yesXno.	neighborhood as an open space or
17. Does the present site offer or include scenic views or vice community?yesXno.	istas known to be important to the
18. Zoning:	
a. Current specific zoning or use classification of site?	LI 200
b. Is proposed use consistent with present zoning or use?	Yes
c. If no, indicate desired zoning or use.	N/A
19. What is the dominant land use and zoning classification project (e.g. single family residential, R-2) and the scale of deexisting land use map)	
Aviation, industrial and open space	
20 Is the site served by existing public utilities?	X ves no

a) If yes, does sufficient capacity exist to a	llow connection? X yesno.
b) If yes, will improvements be necessary	to allow connection? X yesno
21. Is the site located in an agricultural distri	ct certified pursuant to Agriculture and Market
Law, article 25-AA, Section 303 and 304	?yes X no.
22. Is the site located in or substantially contigu	ous to a Critical Environmental Area designated
pursuant to Article 8 of the ECL, and 6 NY	CRR 617?X
23. Has the lease site ever been used for disposa	al of solid or hazardous wastes?
yesXno.	
D. Impact Summary and Mitigation	
1. How many acres of vegetation (trees, shrubs, 0.66 acres	ground covers) will be removed from site?
2. Will any mature forest or other locally importuges X no. Explain.	tant vegetation be removed by this project?
3. Are there plans for erosion control and stabiliplans.	lization?yes <u>X</u> no. Explain and attach
4. Are there any plans for revegetation to replace X yesno. Explain and attach plans.	e that removed during construction?
Areas to be seeded and landscaped.	
5. Will project physically alter any surface water	er bodies? ves X no. Explain.
6. Will project require relocation of any project	s, facilities or homes?yes_X_no. Explain.
7. Number of jobs generated:	
During construction?	33
After project is completed?	38
8. Number of jobs eliminated by this proje	ct None
8. Number of jobs eliminated by this proje	ct None

E. <u>Alternatives</u> - Briefly list alternatives to the proposal considered

Do Nothing Alternative – No hangers are constructed. Aircraft currently using the airport will have to continue to park outdoors in the elements. No additional revenue is generated and no additional jobs are created. Aircraft requiring indoor hangar parking will drop passengers off and fly to another airport and fly back in to puck up passengers. The Result is unnessary trips that will increase noise and a decrease in jobs and revenue for the area. Additionally, the blight of the existing hangars remains, rather than a modernization and redevelopment of the site.

F. Approval and Compliance

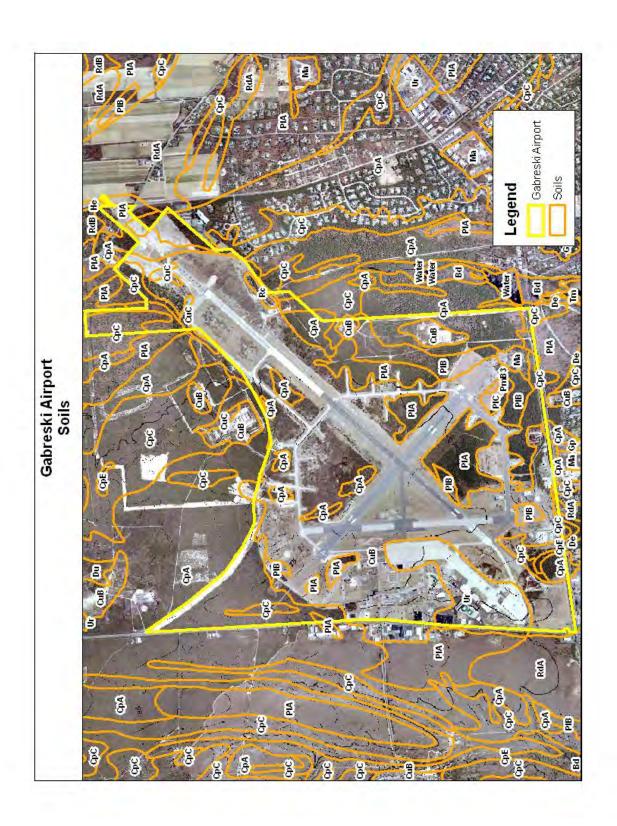
l.	Will project involve funding or financing by any:		
	a. Federal agency (specify); amount_	NO	
	b. State agency (specify); amount_	NO	<u>_</u> .

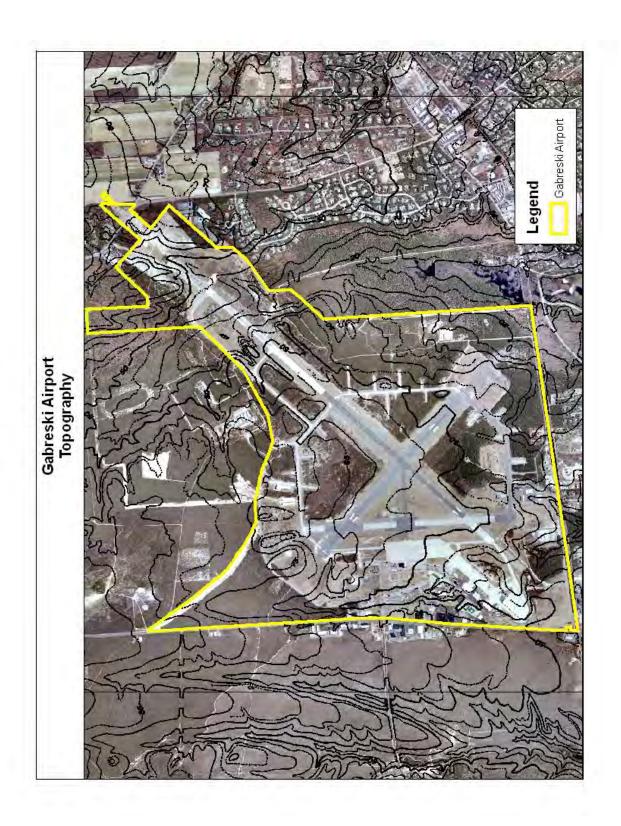
c. Local agency (specify) _____; amount NO ____.

2. Does project require permit or approval from:

	YES	NO	ТҮРЕ
a. Army Corps of Engineers		X	
b. U.S. Environmental Protection		X	
c. Other Federal agency (specify) FAA	X		FAA Approval - 7460
d. N.Y.S. Environmental Conservation Department	X		Stormwater permit
e. Other State agency (specify)		X	
f. County Health Department	X		Sanitary
g. County Planning Department		X	
h. County Public Works Department	X		Building permits
i. Town or Village Board		X	
j. Town or Village Planning Board		X	
k. Town or Village Zoning Board		X	
l. Town or Village Building Department		X	
m. Town or Village Highway Department		X	
n. Town or Village Environmental Agency		X	
o. Suffolk County Fire Marshal	X		Fire Code
p. Other local agency - Suffolk County CEQ	X		SEQRA
			Recommendation







3. Conformance to existing comprehensive or project master plans.

yes no Description

a. Federal <u>X</u> ____

1981 Airport Master Plan - Approved by the Federal Aviation Administration (FAA) on March 5, 1981. The plan called for rehabilitation of existing aviation facilities including runways, taxiways, aircraft parking ramps and buildings. Additional hangars and tie down areas were recommended to meet anticipated future aviation demand. Development of a commercial/industrial park, provide a parallel taxiway for Runway 24, and expansion of the existing terminal building were also recommended. Development of specific measures to prevent ground water pollution and protect the environment was suggested.

1990 Airport Master Plan - In 1991 the FAA reviewed the 1990 Airport Master Plan adopted by Suffolk County and found it consistent with the approved 1981 Airport Master Plan.

b. State <u>X</u>

Comprehensive Special Groundwater Protection

Area Plan by the New York State Department of Environmental Conservation recommends that "the Town of Southampton should permit new industrial development only in those areas where such uses already exist. These areas include the Suffolk County Airport and the adjacent properties that have not been rezoned for residential use."

1995 - Adoption of the Central Pine Barrens Comprehensive Land Use Plan by the Central Pine Barrens Joint Planning and Policy Commission delineated most of the airport property as CGA and designated the Suffolk County Airport as a Southampton Pine Barrens Credit Program The Town of Southampton "receiving area". subsequently revised their codes to conform to the Central Pine Barrens Plan. Except for a few areas, the Central Pine Barrens Plan excludes "from the Core Preservation Area those portions of the airport property which are occupied by the runways, their associated maintenance areas, and those areas identified for future use in the Suffolk County Airport Master Plan approved by the Suffolk County Legislature" (1990).

c. Bi County X The 1970 Nassau-Suffolk Comprehensive

Development Plan states Suffolk County Air Force Base (Westhampton) is owned by Suffolk County and contains three runways, including one 9,000 foot NE-SW and one 5,000 foot NW-SE. It is adequately buffered with vacant land and is highly suitable for development into a general use airport. The base has been reacquired from the Air Force for County control and management for general aviation purposes. In addition, a unit of the Air National Guard will operate from the field.

d. County X 1990 - Updated Airport Study and Master Plan

was prepared by the Suffolk County Planning
Department and submitted to the Suffolk County
Legislature and County Executive who adopted it as
the official airport master plan which was the
culmination of two former studies. The plan calls
for the development of the former U.S. Air Force
Base as a general aviation facility which is set forth
in the "Quitelaim Deed" transferring the property
from the Federal Government to Suffolk County.
The aviation portion of the site is to include
continued use by the military as well as civilian use
including airport services, fuel facilities and
additional hangers and tie-down areas. Aviation use
is in conformance with the Town of Southampton
LI-200 zoning of the site.

Airport Minimum Standards and Airport Rules and Regulations - Rules and regulations have been issued by the County and are intended to ensure the safe and efficient operation of the airport. Rules related to aeronautical operations, ground operations, and procedures to be followed by tenants and users of the airport guarantee uniform expectations are being applied and must be complied with.

Minimum Standards - The County of Suffolk as owner and Sponsor of the Francis S. Gabreski Airport is responsible for all aspects of the administration of this public, general aviation facility, and in order to foster, encourage and insure the economic growth and orderly development of aviation and related aeronautical activities at the

	has established certain standards and requirements for Commercial Aviation Operators. All aviation projects and activities at the airport must comply with the Minimum Standards and Rules and Regulations.
e. Town X	Plan specifically stated that "particular attention should be given to the Suffolk County Air Force Base as the site for light industrial development with airport access" and that "industrial development should be of an industrial park character." Subsequently, the airport and surrounding area were zoned by the town LI-200 for light industrial use which remains in place today. General aviation airports and necessary airport support facilities are allowed in the LI-200 zoning district. Chapter 235 of the Southampton Code dealing with Noise does not apply to "noise of aircraft flight operations."
e. Village	N.A.
PREPARER	Date
TITLE	
SIGNATURE*	
I certify	that the information herein is accurate.
PROJECT DIRECTOR _	Date
TITLE	
SIGNATURE*	
I	certify that the information herein is accurate

Airport by encouraging adequate aeronautical services and facilities for the users of the Airport,

^{*}Signature of both preparer and project director required

Part 2 - RESPONSIBILITY OF LEAD AGENCY

Project Impacts and Their Magnitude

General Information (Read Carefully)

- X In completing the form the reviewer should be guided by the question: Have my decisions and determinations been **reasonable?** The reviewer is not expected to be an expert environmental analyst.
- X Identifying that an effect will be potentially large (column 2) does not mean that it is also necessarily **significant**. Any large impact must be evaluated in PART 3 to determine significance. By identifying an impact in column 2 simply asks that it be looked at further.
- X The **Examples** provided are to assist the reviewer by showing types of impacts and wherever possible the threshold of magnitude that would trigger a response in column 2. The examples are generally applicable throughout the State and for most situations. But, for any specific project or site other examples and/or lower thresholds may be appropriate for a Potential Large Impact rating.
- X Each project, on each site, in each locality, will vary. Therefore, the examples have been offered as guidance. They do not constitute an exhaustive list of impacts and thresholds to answer each question.
- X The number of examples per question does not indicate the importance of each question.

Instructions (Read carefully)

- a. Answer each of the 19 questions in PART 2. Answer **Yes** if there will be **any** impact.
- b. **Maybe** answers should be considered as **Yes** answers.
- c. If answering Yes to a question then check the appropriate box (column 1 or 2) to indicate the potential size of the impact. If threshold impact equals or exceeds any example provided, check column 2. If impact will occur but threshold is lower than example, check column 1.
- d. If reviewer has doubt about size of the impact then consider the impact as potentially large and proceed to PART 3.
- e. If a potentially large impact or effect can be mitigated by a change in the project to a less that large magnitude, check the yes box in column 3. A No response indicates that such a reduction is not possible.

IMPACT ON LAND

1.	Will the proposed action result in a physical change to the project sit	te?	<u>x</u> Y	Yes	No
----	---	-----	------------	-----	----

IMPACT ON LAND Examples that would apply to Column 1	1 Small to Moderate Impact	2 Potential Large Impact	3 Can Impact Be Mitigated By Project Change (Enter Yes or No)
Any construction on slopes of 15% or greater, (15 foot rise per 100 foot of length), or where the general slopes in the project area exceed 10%.			
Construction of land where the depth to the water table is less than 3 feet.			
Construction of paved parking area for 1,000 or more vehicles.			
Construction on land where bedrock is exposed or generally within 3 feet of existing ground surface.			
Construction that will continue for more than one year or involve more than one phase or stage.		Х	
Excavation for mining purposes that would remove more than 1,000 tons of natural material (i.e., rock or soil) per year.			

IMPACT ON LAND	1 Small to Moderate Impact	2 Potential Large Impact	3 Can Impact Be Mitigated By Project Change (Enter Yes or No)
Construction of any new sanitary landfill.			
Construction in a designated floodway.			
Other Impacts (Please describe) An additional 6.75 acres will be leased of which an additional 0.66 acres will be developed for aviation purposes.			
2. Will there be an effect to any unique or unusual land forms found on the yes <u>x</u> no.	site? (i.e., cliffs,	dunes, geolog	ical formations, etc.)
List Specific land forms:			
 IMPACT ON WATER 3. Will proposed action affect any water body designated as protected? (un Conservation Law, ECL) yesx no. 	der Articles 15,2	24,25 of the En	vironmental
IMPACT ON WATER (Examples that would apply to column 2)	1 Small to Moderate Impact	2 Potential Large Impact	3 Can Impact Be Mitigated By Project Change (Enter Yes or No)
Developable area of site contains a protected water body.			
Dredging more than 100 cubic yards of material from channel of a protected stream.			
Extension of utility distribution facilities through a protected water body.			
Construction in a designated freshwater or tidal wetland.			
Please List Other Impacts:			
4. Will proposed action affect any non-protected existing or new body of w	ater? yes	x no	
A 10% increase or decrease in the surface area of any body of water or more than a 10 acre increase or decrease.			
Construction of a body of water that exceeds 10 acres of surface area.			
Please List Other Impacts:			
5. Will proposed action affect surface or groundwater quality? yes:	x no		
Proposed Action will require a discharge permit - stormwater & sewage.	X		
Proposed Action requires use of a source of water that does not have approval to serve proposed (project) action.			
Proposed Action requires water supply from wells with greater than 45 gallons per minute pumping capacity.			

IMPACT ON WATER (cont.) (Examples that would apply to column 2)	1 Small to Moderate Impact	2 Potential Large Impact	3 Can Impact Be Mitigated By Project Change (Enter Yes or No)
Construction or operation causing any contamination of a public water supply system.			
Proposed Action will adversely affect groundwater.			
Liquid effluent will be conveyed off the site to facilities which presently do not exist or have inadequate capacity.			
Proposed Action requiring a facility that would use water in excess of 20,000 gallons per day.			
Proposed Action will likely cause siltation or other discharge into an existing body of water to the extent that there will be an obvious visual contrast to natural conditions.			
Proposed Action will require the storage of petroleum products greater than 1,100 gallons.			
Proposed Action will allow residential uses in areas without water and/or sewer services.			
Proposed Action locates commercial and/or industrial uses which may require new or expansion of existing waste treatment and/or storage facilities.			
Please list other impacts:			
6. Will proposed action alter drainage flow, patterns or surface water runoff	? yesx	no.	
Proposed Action would impede flood water flows.			
Proposed Action is likely to cause substantial erosion.			
Proposed Action is incompatible with existing drain patterns.			
Proposed Action will allow development in a designated floodway.			
Please list other impacts:			
IMPACT ON AIR 7. Will proposed action affect air quality? yes _x_ no.		_	
IMPACT ON AIR (Examples that would apply to column 2)	1 Small to Moderate Impact	2 Potential Large Impact	3 Can Impact Be Mitigated By Project Change (Enter Yes or No)
Proposed Action will induce 1,000 or more vehicle trips in given hour.			
Proposed Action will result in the incineration of more than 1 ton of refuse per hour.			

IMPACT ON AIR (cont.)	1 Small to Moderate Impact	2 Potential Large Impact	3 Can Impact Be Mitigated By Project Change (Enter Yes or No)
Proposed Action emission rate of all contaminants will exceed 5 lbs. per hour or a heat source producing more than 10 million BTU's per hour.			
Proposed Action will allow an increase in the amount of land committed to industrial use.			
Proposed Action will allow an increase in the density of industrial development in existing industrial areas.			
Please List Other Impacts:			
IMPACT ON PLANTS AND ANIMALS 8. Will Proposed Action affect any threatened or endangered species? IMPACT ON PLANTS AND ANIMALS (Examples that would apply to Column 2)	yes <u>x</u> no. 1 Small to Moderate Impact	2 Potential Large Impact	3 Can Impact Be Mitigated By Project Change (Enter Yes or No)
Reduction of one or more species listed on the New York or Federal list, using the site, over or near site or found on the site.			
Removal of any portion of a critical or significant wildlife habitat.			
Application of pesticide or herbicide over more than twice a year other than for agricultural purposes.			
Please list other impacts:			
9. Will Proposed Action substantially affect non-threatened or endangered s Proposed Action would substantially interfere with any resident or migratory fish or wildlife species.	species? Yes	x No	
Proposed Action requires the removal of more than 10 acres of mature forest (over 100 years of age) or other locally important vegetation.			
IMPACT ON AGRICULTURAL LAND RESOURCES 10. Will the Proposed Action affect agricultural land resources? Yes	x No		
IMPACT ON AGRICULTURAL LAND RESOURCES (Examples that would apply to Column 2)	1 Small to Moderate Impact	2 Potential Large Impact	3 Can Impact Be Mitigated By Project Change (Enter Yes or No)
The Proposed Action would sever, cross through, or limit access to a field of agricultural land (includes cropland, hayfields, pasture, vineyard, orchard, etc.			

IMPACT ON AGRICULTURAL LAND RESOURCES (cont.)	1 Small to Moderate Impact	2 Potential Large Impact	3 Can Impact Be Mitigated By Project Change (Enter Yes or No)
Construction activity would excavate or compact the soil profile of agricultural land.			
The Proposed Action would irreversibly convert more than 10 acres of agricultural land or, if located in an Agricultural District, more than one acre of agricultural land.			
The Proposed Action would disrupt agricultural land management systems (e.g., subsurface drain lines, outlet ditches, strip cropping); prevent agricultural land management measures from being installed; or create a need for such measures (e.g., cause a farm field to drain poorly due to increased runoff)			
Prime or unique farmland as defined by USDA-SCS 7 CFR Part 657 and governed by the Farmland Protection Policy Act of 1981 is involved.			
Please list other impacts:			

IMPACT ON AESTHETIC RESOURCES OR COMMUNITY CHARACTER

11. Will proposed action affect aesthetic resources, or the character of the neighborhood or community? Yes x No 3 IMPACT ON AESTHETIC RESOURCES OR COMMUNITY Small to Potential Can Impact Be **CHARACTER** Moderate Large Mitigated By (Examples that would apply to column 2) **Project Change Impact Impact** (If Necessary Use the Visual EAF Addendum in Section 617.23) (Enter Yes or No) Introduction of proposed land uses, projects or project components obviously different or in sharp contrast to current surrounding land use patterns or existing man-made additions to the landscape. Introduction of proposed land uses, projects or project components as described in the above example that will be visible to users of aesthetic resources. This will eliminate or significantly reduce the public enjoyment or appreciation of the appearance or aesthetic qualities of a resource or community character. Introduction of project components that will result in the elimination or significant screening of scenic views known to be important to the area. Please list other impacts:

IMPA	CT (N H	HSTO	RIC	AND	ARCHEOL	OGICAL	RESOURCES
TIVII A		,,,,,,,,,,,,,,,,,,,,,,,,,,,,,,,,,,,,,,,	иото				A) (

12.	Will Proposed Action im	npact any site or structur	e of historic, prehi	storic or paleontogic	al importance?	Yes	X	No
-----	-------------------------	----------------------------	----------------------	-----------------------	----------------	-----	---	----

IMPACT ON HISTORIC AND ARCHEOLOGICAL RESOURCES (Examples that would apply to column 2)	1 Small to Moderate Impact	2 Potential Large Impact	3 Can Impact Be Mitigated By Project Change (Enter Yes or No)
Proposed Action occurring wholly or partially within or contiguous to any facility or site listed or eligible for listing on the State or National Register of historic places.			
Any impact to an archeological site or fossil bed located within the project site.			
Proposed Action will occur in an area designated as sensitive for archeological sites on the NSY Site Inventory.			
Please list other impacts:			

IMPACT ON OPEN SPACE AND RECREATION

13. Will Proposed Action affect the quantity or quality of existing or future open spaces or recreational opportunities? Yes x No

IMPACT ON OPEN SPACE AND RECREATION (Examples that would apply to column 2)	1 Small to Moderate Impact	2 Potential Large Impact	3 Can Impact Be Mitigated By Project Change (Enter Yes or No)
The permanent foreclosure of a future recreational opportunity.			
A major reduction of an open space important to the community.			
Please list other impacts:			

IMPACT ON CRITICAL ENVIRONMENTAL AREAS

14. Will Proposed Action impact the exceptional or unique characteristics of a critical environmental area (CEA) established pursuant to subdivision 6 NYCRR 617.14(g)?___Yes__x_No
List the environmental characteristics that caused the designation of the CEA.

1984 Suffolk County Pine Barrens Zone for habitat protection

1992 Central Suffolk (South) SGPA for groundwater protection

1993 State Central Pine Barrens Area for habitat and groundwater protection (see Appendix C for Pine Barrens Standards and Guidelines for Land Use within the CGA).

IMPACT ON CRITICAL ENVIRONMENTAL AREAS (Examples that would apply to column 2)	1 Small to Moderate Impact	2 Potential Large Impact	3 Can Impact Be Mitigated By Project Change (Enter Yes or No)
Proposed Action to locate within the CEA?	X		
Proposed Action will result in a reduction in the quantity of the resource?			
Proposed Action will result in a reduction in the quality of the resource?			
Proposed Action will impact the use, function or enjoyment of the resource?			
Please list other impacts.			

IMPACT ON TRANSPORTATION

15. Will there be an effect to existing transportation systems? $\underline{\hspace{1cm}}$ Yes $\underline{\hspace{1cm}}$ No

IMPACT ON TRANSPORTATION (Examples that would apply to column 2)	1 Small to Moderate Impact	2 Potential Large Impact	3 Can Impact Be Mitigated By Project Change (Enter Yes or No)
Alteration of present patterns of movement of people and/or goods.			
Proposed Action will result in severe traffic problems			
Please list other impacts:			

IMPACT ON ENERGY

16. Will proposed action affect the communities sources of fuel or energy supply? Yes No 1 2 Can Impact Be **IMPACT ON ENERGY** Small to Potential (Examples that would apply to column 2) Moderate Large Mitigated By **Impact Project Change Impact** (Enter Yes or No) Proposed Action will cause a greater than 5% increase in any form of energy in municipality. Proposed Action will require the creation or extension of an energy transmission or supply system to serve more than 50 single or two family residences. Please list other impacts:

IMPACT ON NOISE

17. Will there be objectionable odors, noise, glare, vibration or electrical disturbance as a result of the Proposed Action? Yes x No

IMPACT ON NOISE (Examples that would apply to column 2)	1 Small to Moderate Impact	2 Potential Large Impact	3 Can Impact Be Mitigated By Project Change (Enter Yes or No)
Blasting within 1,500 feet of a hospital, school or other sensitive facility.			
Odors will occur routinely (more than one hour per day).			
Proposed Action will produce operating noise exceeding the local ambient noise levels for noise outside of structures.			
Proposed Action will remove natural barriers that would act as a noise screen.			
Please list other impacts: aircraft noise has been ongoing from the airport since the 1940s and is within FAA standards and in conformance with the Town of Southampton Noise Code			

IMPACT ON PUBLIC HEALTH AND (HAZARDS) SAFETY

18. Will Proposed Action affect public health and safety? ___ Yes __x __ No

IMPACT ON PUBLIC HEALTH AND (HAZARDS) SAFETY (Examples that would apply to column 2)	1 Small to Moderate Impact	2 Potential Large Impact	3 Can Impact Be Mitigated By Project Change (Enter Yes or No)
Proposed Action will cause a risk of explosion or release of hazardous substances (i.e. oil, pesticides, chemicals, radiation, etc.) in the event of accident or upset conditions, or there will be a chronic low level discharge or emission.			
Proposed Action will result in the burial of "hazardous wastes" (i.e. toxic, poisonous, highly reactive, radioactive, irritating, infectious, etc., including wastes that are solid, semi-solid, liquid or contain gases).			
Storage facilities for one million or more gallons of liquified natural gas or other liquids.			
Please list other impacts:			

IMPACT ON GROWTH AND CHARACTER OF COMMUNITY OR NEIGHBORHOOD

19. Will Proposed Action affect the character of the existing Community?	Yes x N	lo .	
	1	2	3
IMPACT ON GROWTH AND CHARACTER OF COMMUNITY	Small to	Potential	Can Impact Be
OR NEIGHBORHOOD	Moderate	Large	Mitigated By

(Examples that would apply to column 2)	Impact	Impact	Project Change (Enter Yes or No)
The population of the city, town or village in which the project is likely to grow by more than 5% of resident human population.			
The municipal budgets for capital expenditures or operating services will increase by more than 5% per year as a result of this project.			
Will involve any permanent facility of a non-agricultural use on more than one acre in an agricultural district or remove more than 10 acres of (prime) agricultural lands from cultivation.			
Proposed Action will replace or eliminate existing facilities, structures or areas of historic importance to the community.			
Development will in induce an influx of a particular age group with special needs.			
Proposed Action will set an important precedent for future projects.			
Proposed Action will relocate 15 or more employees in one or more businesses.			
Please List other impacts:			

PU	RI	\mathbf{IC}	IN	PI	ΙT	Г
	1)1	\mathbf{u}	117		U	

20. 1	Is there public controversy related to Potential Adverse Environmental I	mpacts? Ye	s <u>x</u> No	
	her government or citizens of adjacent communities have expressed position or rejected the project or have not been contacted.			
Obj	jections to the project from within the community.			

If Any Action in Part 2 Is Identified as a Potential Large Impact or If You Cannot Determine the Magnitude of Impact, Proceed to Part 3

Determination of Significance					
Portions of EAF completed for this project: <u>x</u> Par	rt 1 <u>x</u> Part 2 <u>x</u> Part 3				
Upon review of the information recorded on this EAF (Parts impact, it is reasonably determined that:	s 1, 2 and 3) and considering both the magnitude and importance of each				
A. The project will result in no major impacts and, then Prepare a negative declaration:	refore, is one which may not cause significant damage to the environment.				
B. For unlisted actions only. Although the project significant effect in this case because the mitigation	could have a significant effect on the environment, there will not be a measures described in Part # have been included as part of the proposed				
project. Prepare a CONDITIONAL negative declaration: C. The project will result in one or more major adverse impacts that cannot be reduced and may cause significant damage to environment. Prepare a positive declaration , proceed with EIS:					
Signature of Preparer (if different from responsible officer)	Date				
Signature of Responsible Officer in Lead Agency	Print or Type Name of Responsible Officer in Lead Agency				
Suffolk County					
Name of Lead Agency	Date				

Part 3 - Responsibility of Lead Agency

Evaluation of the Importance of Impacts

Information

Part 3 is prepared if one or more impact or effect is considered to be potentially large.

The amount of writing necessary to answer Part 3 may be determined by answering the question: In **briefly** completing the instructions below, have I placed in this record sufficient information to indicate the reasonableness of my decisions?

Instructions

Complete the following for each impact or effect identified in Column 2 of Part 2:

- 1. Briefly describe the impact.
- 2. Describe (if applicable) how the impact might be mitigated or reduced to a less than large impact by project change.
- 3. Based on the information available, decide if it is reasonable to conclude that this impact is **important** to the municipality (city, town or village) in which the project is located.

To answer the question of importance, consider:

- The probability of the impact or effect occurring
- The duration of the impact or effect
- Its irreversibility, including permanently lost resources of value
- Whether the impact or effect can be controlled
- The regional consequence of the impact or effect
- Its potential divergence from local needs and goals
- Whether known objectives to the project apply to this impact or effect

Determination of Significance

An action is considered to be significant if:

One (or more) impact(s) is determined to **be** (both) **large** and its (their) consequence, based on the review above, is **important.**

Part 3 Statements

(Continue on Attachments, as needed)

For EAF Part II Question 1. - Impact on Land - the potential large impact box was checked for the sub-question "Construction that will continue for more than one year or involve more than one phase or stage" because the proposed project is proposed to take place in 2 phases with a total construction time of 60 months. However, this project length is not anticipated to result in a significant adverse impact on the environment because the proposed project is proposed to take place in the Gabreski Airport Land Use Plan's designated Aviation Development area and because the proposed project is not adjacent to uses that would be sensitive to the minor noise and visual impacts that may result from construction. In addition, the phased nature of the construction will limit the disturbance to the airport and allow for displaced airplanes to be stored in adjacent hangers while the new hanger is being constructed. Phase I involves the demolition of the hanger and construction of a new hanger with attached office space on Parcel 2 while Phase II involves the demolition of a hanger and the construction of a second hanger with additional office space on Parcel 3. There is space in the hanger located on Parcel 5 for planes displaced during the demolition and construction process. In addition, because the construction is proposed to be done in phases the construction is not anticipated to be continuous in nature.

CEQ RESOLUTION NO. 31-2015, AUTHORIZING ADOPTION OF JULY 15, 2015 CEQ MINUTES

WHEREAS, the Council on Environmental Quality has received and reviewed the July 15, 2015 meeting minutes; now, therefore, be it

1st RESOLVED, that a quorum of the Council on Environmental Quality, having heard and accepted all comments and necessary corrections hereby adopts the meeting minutes of July 15, 2015

DATED: 8/19/2015

RECORD OF CEQ RESOLUTION VOTES

CEQ APPOINTED MEMBERS	AYE	NAY	ABSTAIN	NOT PRESENT	RECUSED
James Bagg	\boxtimes				
Eva Growney	\boxtimes				
Thomas C. Gulbransen	\boxtimes				
Hon. Kara Hahn				\boxtimes	
Michael Kaufman	\boxtimes				
Daniel Pichney				\boxtimes	
Gloria G. Russo			\boxtimes		
Mary Ann Spencer				\boxtimes	
Larry Swanson			\boxtimes		
CAC REPRESENTATIVES					

Recommendation: Adoption of minutes as amended

Motion: Mr. Kaufman Second: Mr. Bagg

Further information may be obtained by contacting:

Andrew P. Freleng, Chief Planner Council on Environmental Quality P.O. Box 6100 Hauppauge, New York 11788 Tel: (631) 853-5191

COUNTY OF SUFFOLK



DEPARTMENT OF ECONOMIC DEVELOPMENT AND PLANNING DIVISION OF PLANNING AND ENVIRONMENT

COUNCIL ON ENVIRONMENTAL QUALITY

Gloria Russo Chairperson CEQ

MEMORANDUM

TO:

Honorable Steven Bellone, Suffolk County Executive

Honorable DuWayne Gregory, Presiding Officer

FROM:

Gloria Russo, Chairperson

DATE:

August 24, 2015

RE:

CEQ Review of the Proposed Improvements to Suffolk County Sewer District #1 – Port

Jefferson – CP8169, Town of Brookhaven, Village of Port Jefferson

At its August 19, 2015 meeting, the CEQ reviewed the above referenced matter. Pursuant to Chapter 450 of the Suffolk County Code, and based on the information received, as well as that given in a presentation by Ben Wright, Principal Civil Engineer, Suffolk County Department of Public Works, the Council advises the Suffolk County Legislature and County Executive, in CEQ Resolution No. 32-2015, a copy of which is attached, that the proposed project be considered an Unlisted Action under SEQRA that will not have significant adverse impacts on the environment.

If the Legislature concurs with the Council on Environmental Quality's recommendation that the project will not have a significant adverse impact on the environment, the Presiding Officer should cause to be brought before the Legislature for a vote, a resolution determining that the proposed action is an Unlisted Action pursuant to SEQRA that will not have significant adverse impacts on the environment (negative declaration). However, if the Legislature has further environmental concerns regarding this project and needs additional information, the Presiding Officer should remand the case back to the initiating unit for the necessary changes to the project and EAF or submit a resolution authorizing the initiating unit to prepare a draft environmental impact statement (positive declaration).

Enclosed for your information is a copy of CEQ Resolution No. 32-2015 which sets forth the Council's recommendations. The project EAF and supporting documentation can be viewed online at http://www.suffolkcountyny.gov/Departments/Planning/Boards/CouncilonEnvironmentalQuality.

cc: All Suffolk County Legislators
Tim Laube, Clerk of Legislature
George Nolan, Attorney for the Legislature
Sarah Lansdale, Director of Planning, Department of Economic Development and Planning
Andrew Freleng, Chief Planner, Department of Economic Development and Planning
Dennis Brown, Suffolk County Attorney

CEQ RESOLUTION NO. 32-2015, RECOMMENDATION CONCERNING A SEQRA CLASSIFICATION AND DETERMINATION FOR THE PURPOSES OF CHAPTER 450 OF THE SUFFOLK COUNTY CODE PURPOSED IMPROVEMENTS TO SUFFOLK COUNTY SEWER DISTRICT #1 – PORT JEFFERSON – CP8169, TOWN OF BROOKHAVEN, VILLAGE OF PORT JEFFERSON

WHEREAS, at its August 19, 2015 meeting, the Suffolk County Council on Environmental Quality (CEQ) reviewed the EAF and associated information submitted by the Suffolk County Department of Public Works; and

WHEREAS, a presentation regarding the project was given at the meeting by Ben Wright, Principal Civil Engineer, Suffolk County Department of Public Works; and

WHEREAS, the proposed action is for the installation of additional screening to be contained within a new approximately 14 foot by 25 foot building located between an existing Headworks Building and a settling tank at the Suffolk County Sewer District # 1 wastewater treatment facility in Port Jefferson; and

WHEREAS, the additional screening will satisfy high sewage flows and provide redundancy at the wastewater treatment facility; now, therefore, be it

1st RESOLVED, that based on the information received and presented, a quorum of the CEQ hereby recommends to the Suffolk County Legislature and County Executive that the proposed project be classified as an Unlisted Action under the provisions of Title 6 NYCRR Part 617 and Chapter 450 of the Suffolk County Code; and, be it further

2nd **RESOLVED**, that based on the information received, a quorum of the CEQ recommends to the Suffolk County Legislature and County Executive, pursuant to Title 6 NYCRR Part 617 and Chapter 450 of the Suffolk County Code, that the proposed action will not have significant adverse impacts on the environment for the following reasons:

- 1. The proposed action will not exceed any of the criteria in 6 NYCRR, Section 617.7, which sets forth thresholds for determining significant effect on the environment as demonstrated in the Environmental Assessment Form:
- 2. The proposal does not significantly threaten any unique or highly valuable environmental or cultural resources as identified in or regulated by the Environmental Conservation Law of the State of New York or the Suffolk County Charter and Code;
- 3. The parcel does not appear to suffer from any severe environmental development constraints (limiting soil properties, high groundwater or unmanageable slopes);
- 4. the proposal will provide the wastewater treatment plant with increased redundancy and ability to handle high sewage flows;
- 5. the proposed building will be similar in height and will be built with similar construction materials to the existing facilities at the wastewater treatment facility;

3rd RESOLVED, that it is the recommendation of the Council that the Legislature and County Executive adopt a SEQRA determination of non-significance (negative declaration).

DATED: 8/19/2015

RECORD OF CEQ RESOLUTION VOTES

CEQ APPOINTED MEMBERS	AYE	NAY	ABSTAIN	NOT PRESENT	RECUSED
James Bagg	\boxtimes				
Eva Growney	\boxtimes				
Thomas C. Gulbransen	\boxtimes				
Hon. Kara Hahn	\boxtimes				
Michael Kaufman	\boxtimes				
Daniel Pichney	\boxtimes				
Gloria G. Russo	\boxtimes				
Mary Ann Spencer				\boxtimes	
Larry Swanson	\boxtimes				
CAC REPRESENTATIVES					

Recommendation: Unlisted Action, Negative Declaration

Motion: Mr. Kaufman Second: Mr. Gulbransen

Further information may be obtained by contacting:

Andrew P. Freleng, Chief Planner Council on Environmental Quality P.O. Box 6100 Hauppauge, New York 11788

Tel: (631) 853-5191

COUNTY OF SUFFOLK



DEPARTMENT OF ECONOMIC DEVELOPMENT AND PLANNING DIVISION OF PLANNING AND ENVIRONMENT

COUNCIL ON ENVIRONMENTAL QUALITY

Gloria Russo Chairperson CEQ

MEMORANDUM

TO: Honorable Steven Bellone, Suffolk County Executive

Honorable DuWayne Gregory, Presiding Officer

FROM: Gloria Russo, Chairperson

DATE: August 24, 2015

RE: CEQ Review of the Proposed Sheltair Lease Amendment and Hangar Redevelopment at

Suffolk County Francis Gabreski Airport, Town of Southampton

At its August 19, 2015 meeting, the CEQ reviewed the above referenced matter. Pursuant to Chapter 450 of the Suffolk County Code, and based on the information received, as well as that given in a presentation by Tony Ceglio, Airport Manager, Suffolk County Department of Economic Development and Planning, the Council advises the Suffolk County Legislature and County Executive, in CEQ Resolution No. 33-2015, a copy of which is attached, that the proposed project be considered an Unlisted Action under SEORA that will not have significant adverse impacts on the environment.

If the Legislature concurs with the Council on Environmental Quality's recommendation that the project will not have a significant adverse impact on the environment, the Presiding Officer should cause to be brought before the Legislature for a vote, a resolution determining that the proposed action is an Unlisted Action pursuant to SEQRA that will not have significant adverse impacts on the environment (negative declaration). However, if the Legislature has further environmental concerns regarding this project and needs additional information, the Presiding Officer should remand the case back to the initiating unit for the necessary changes to the project and EAF or submit a resolution authorizing the initiating unit to prepare a draft environmental impact statement (positive declaration).

Enclosed for your information is a copy of CEQ Resolution No. 33-2015 which sets forth the Council's recommendations. The project EAF and supporting documentation can be viewed online at http://www.suffolkcountyny.gov/Departments/Planning/Boards/CouncilonEnvironmentalQuality.

cc: All Suffolk County Legislators
Tim Laube, Clerk of Legislature
George Nolan, Attorney for the Legislature
Sarah Lansdale, Director of Planning, Department of Economic Development and Planning
Andrew Freleng, Chief Planner, Department of Economic Development and Planning
Dennis Brown, Suffolk County Attorney

CEQ RESOLUTION NO. 33-2015, RECOMMENDATION CONCERNING A SEQRA CLASSIFICATION AND DETERMINATION FOR THE PURPOSES OF CHAPTER 450 OF THE SUFFOLK COUNTY CODE PURPOSED SHELTAIR LEASE AMENDMENT AND HANGAR REDEVELOPMENT AT SUFFOLK COUNTY FRANCIS GABRESKI AIRPORT, TOWN OF SOUTHAMPTON

WHEREAS, at its August 19, 2015 meeting, the Suffolk County Council on Environmental Quality (CEQ) reviewed the EAF and associated information submitted by the Suffolk County Department of Economic Development and Planning; and

WHEREAS, a presentation regarding the project was given at the meeting by Tony Ceglio, Airport Manager, Suffolk County Economic Development and Planning; and

WHEREAS, the proposed action is for an amendment to the Sheltair Westhampton, LLC (Sheltair) Fixed Base Operator lease at Gabreski Airport and for the demolition of old hangers and an outdated building and the construction of two new hangers with attached office space; and

WHEREAS, the redevelopment would be located in an area that has previously been developed for aviation purposes and is in conformance with the Francis S. Gabreski Airport's adopted 1990 Airport Master Plan Update and the 2008 Airport Master Plan Draft Update; now, therefore, be it

1st RESOLVED, that based on the information received and presented, a quorum of the CEQ hereby recommends to the Suffolk County Legislature and County Executive that the proposed project be classified as an Unlisted Action under the provisions of Title 6 NYCRR Part 617 and Chapter 450 of the Suffolk County Code; and, be it further

2nd RESOLVED, that based on the information received, a quorum of the CEQ recommends to the Suffolk County Legislature and County Executive, pursuant to Title 6 NYCRR Part 617 and Chapter 450 of the Suffolk County Code, that the proposed action will not have significant adverse impacts on the environment for the following reasons:

- 1. the proposed action will not exceed any of the criteria in Section 617.7 of Title 6 NYCRR which sets forth thresholds for determining significant effect on the environment, as demonstrated in the Environmental Assessment Form;
- 2. the parcels do not appear to suffer from any severe environmental development constraints (limiting soil properties, a high groundwater table, and/or unmanageable slopes);
- 3. the proposed action is in conformance with the Francis S. Gabreski Airport's adopted 1990 Airport Master Plan Update and the 2008 Airport Master Plan Draft Update;
- 4. the proposed action has been reviewed by the Gabreski Airport Conservation Assessment Committee (GACAC) which found that the project will not result in any significant adverse impacts on the environment;
- 5. all necessary permits and approvals will be obtained for the proposed action;

- 6. a demolition and construction disposal plan will be developed for the proposed action to insure that the demolition and construction of hangers will be done in accordance with all applicable regulations and that all demolition/construction debris will be properly transported and disposed of at an approved landfill facility;
- 7. a pre and post construction water management and sediment control plan will be developed for the proposed action;
- 8. a detailed landscaping, signage and lighting plan will be developed for the proposed action:
- 9. SheltAir Westhampton, LLC is aware of the Gabreski Airport Voluntary Noise Abatement Procedures and will put a link to any noise abatement procedures on their website and will send a representative to the Noise Mitigation Committee;
- 10. all waste oil will be handled in accordance with NYSDEC and Suffolk County Department of Health regulations;

3rd RESOLVED, that it is the recommendation of the Council that the Legislature and County Executive adopt a SEQRA determination of non-significance (negative declaration).

DATED: 8/19/2015

RECORD OF CEQ RESOLUTION VOTES

CEQ APPOINTED MEMBERS	AYE	NAY	ABSTAIN	NOT PRESENT	RECUSED
James Bagg	\boxtimes				
Eva Growney	\boxtimes				
Thomas C. Gulbransen	\boxtimes				
Hon. Kara Hahn	\boxtimes				
Michael Kaufman	\boxtimes				
Daniel Pichney	\boxtimes				
Gloria G. Russo	\boxtimes				
Mary Ann Spencer				\boxtimes	
Larry Swanson	\boxtimes				
CAC REPRESENTATIVES					

Recommendation: Unlisted Action, Negative Declaration

Motion: Mr. Kaufman Second: Mr. Gulbransen

Further information may be obtained by contacting:

Andrew P. Freleng, Chief Planner Council on Environmental Quality P.O. Box 6100 Hauppauge, New York 11788

Tel: (631) 853-5191

COUNTY OF SUFFOLK



DEPARTMENT OF ECONOMIC DEVELOPMENT AND PLANNING
DIVISION OF PLANNING AND ENVIRONMENT
COUNCIL ON ENVIRONMENTAL QUALITY

Gloria Russo Chairperson CEQ

MEMORANDUM

TO: Honorable Steven Bellone, Suffolk County Executive

Honorable DuWayne Gregory, Presiding Officer

FROM: Gloria Russo, Chairperson

DATE: August 24, 2015

RE: CEQ Review of the Recommended SEQRA Classifications of Legislative Resolutions

Laid on the Table July 28, 2015

At its August 19, 2015 meeting, the CEQ reviewed the above referenced matter. Pursuant to Chapter 450 of the Suffolk County Code, and based on the information received, the Council recommends to the Suffolk County Legislature and County Executive in CEQ Resolution No. 34-2015, a copy of which is attached, that the enclosed list of legislative resolutions laid on the table July 28, 2015, be classified pursuant to SEQRA as so indicated in the left hand margin. The majority of the proposed resolutions are Type II actions pursuant to the appropriate section of Title 6 NYCRR Part 617.5, with no further environmental review necessary. Unlisted and Type I actions require that the initiating unit of County government prepare an Environmental Assessment Form (EAF) or other SEQRA documentation and submit it to the CEQ for further SEQRA review and recommendations.

Enclosed for your information is a copy of CEQ Resolution No. 34-2015 setting forth the Council's recommendations along with the associated list of legislative resolutions. If the Council can be of further help in this matter, please let us know.

Enc.

cc: All Suffolk County Legislators
Tim Laube, Clerk of Legislature
George Nolan, Attorney for the Legislature
Sarah Lansdale, Director of Planning, Department of Economic Development and Planning
Andrew Freleng, Chief Planner, Department of Economic Development and Planning
Dennis Brown, Suffolk County Attorney

CEQ RESOLUTION NO. 34-2015, RECOMMENDATION CONCERNING SEQRA CLASSIFICATIONS OF LEGISLATIVE RESOLUTIONS LAID ON THE TABLE JULY 28, 2015 PURSUANT TO CHAPTER 450 OF THE SUFFOLK COUNTY CODE

WHEREAS, the legislative packet regarding resolutions laid on the table July 28, 2015 has been received in the CEQ office; and

WHEREAS, staff has preliminarily reviewed the proposed resolutions and recommended SEQRA classifications; now, therefore, be it

1st RESOLVED, that in the judgment of the CEQ, based on the information received and presented, a quorum of the Council recommends to the Suffolk County Legislature and County Executive, pursuant to Chapter 450 of the Suffolk County Code, that the attached list of actions and projects be classified by the Legislature and County Executive pursuant to SEQRA as so indicated.

DATED: 8/20/2015

PROJECT #: PLN-33-2015 RESOLUTION #: 34-2015 DATE: August 19, 2015

RECORD OF CEQ RESOLUTION VOTES

CEQ APPOINTED MEMBERS	AYE	NAY	ABSTAIN	NOT PRESENT	RECUSED
James Bagg	\boxtimes				
Eva Growney	\boxtimes				
Thomas C. Gulbransen	\boxtimes				
Hon. Kara Hahn	\boxtimes				
Michael Kaufman	\boxtimes				
Daniel Pichney	\boxtimes				
Gloria G. Russo	\boxtimes				
Mary Ann Spencer				\boxtimes	
Larry Swanson	\boxtimes				
CAC REPRESENTATIVES					

Motion: Mr. Bagg Second: Ms. Growney

Further information may be obtained by contacting:

Andrew P. Freleng, Chief Planner Council on Environmental Quality P.O. Box 6100 Hauppauge, New York 11788

Tel: (631) 853-5191

LAID ON THE TABLE JULY 28, 2015

Type II Action 6 NYCRR 617.5(c) 1564. (20)(27)	Adopting Local Law No2015, A Local Law establishing a Drug Stewardship Program for . Suffolk County. (Hahn) <u>HEALTH</u>
Type II Action 6 NYCRR 617.5(c) 1565. (20)(27)	Amending Resolution No. 570-2015, developing a Wellness Program for County employees. (Lindsay) **ADOPTED WITH C/N 7/28/2015**
Type II Action	Appropriating funds in connection with Building Safety Improvements (CP 1603). (Co. Exec.) PUBLIC WORKS, TRANSPORTATION AND ENERGY
Type II Action 6 NYCRR 617.5(c) (1)(2)(7)(20)(27) 1567	Appropriating funds in connection with modifications for compliance with Americans with Disabilities Act (ADA) (CP 1738). (Co. Exec.) <u>PUBLIC WORKS, TRANSPORTATION AND ENERGY</u>
Type II Action 6 NYCRR 617.5(c) (20)(27) 1568	Amending the 2015 Adopted Operating Budget to modify the Cost Of Living Adjustment (COLA) allocated by the New York State Office of Alcoholism and Substance Abuse Services (NYS OASAS) to various contract agencies and one-time only reduction in State Aid to Pederson-Krag Gambling Program. (Co. Exec.) <u>HEALTH</u>
Unlisted Action 1569	Sale of County-owned real estate pursuant to Section 72-h of the General Municipal Law Town of Brookhaven - (SCTM No. 0200-611.00-03.00-017.000). (Co. Exec.) WAYS & MEANS
Town of Brookhaven is SEQRA Lead Agency	Amending the Adopted 2015 Operating Budget to transfer funds from Fund 477 Water. Quality Protection, amending the 2015 Capital Budget and Program, and appropriating funds in connection with Aquatic Habitat Restoration of Various Shellfish Species and Eelgrass in Bellport Bay (CP 8710.416). (Co. Exec.) ENVIRONMENT , PLANNING AND AGRICULTURE
College is SEQRA	Appropriating funds in connection with the Renewable Energy and Stem Center - Grant . Campus (CP 2141). (Co. Exec.) <u>EDUCATION AND INFORMATION TECHNOLOGY</u>
Lead Agency Suffolk County Community College is SEQRA	Appropriating funds in connection with the Master Plan Update - College Wide (CP 2186). (Co. Exec.) <u>EDUCATION AND INFORMATION TECHNOLOGY</u>
Lead Agency	To readjust, compromise, and grant refunds and chargebacks on correction or errors/County . Treasurer By: County Legislature (Control No. 431). (Co. Exec.) <u>BUDGET AND FINANCE</u>
Unlisted Action	Sale of County-owned real estate pursuant to Local Law No. 13-1976 U.S. Bank National Association, as trustee, successor in interest to Wachovia Bank, N.A., as trustee for Park Place Securities, Inc., asset-backed pass-through Certificates, Series 2004-WWF1 (SCTM No. 0209-021.00-03.00-004.001 f/k/a 0200-978.90-03.00-004.001). (Co. Exec.) WAYS & MEANS
Type II Action 6 NYCRR 617.5(c) (18)(20)(21)(27) 1575.	Appropriating funds in connection with the improvements to Sewer District No. 7 relative to sewering potential development in North Bellport and Downtown Bellport Village (CP 8194). (Co. Exec.) PUBLIC WORKS, TRANSPORTATION AND ENERGY

Amending the 2015 Capital Budget and Program and appropriating funds in connection with Type II Action 6 NYCRR 1576. Planning and Design of Nitrogen Reduction Projects (CP 8197). (Co. Exec.) PUBLIC 617.5(c) WORKS, TRANSPORTATION AND ENERGY (18)(20)(21)(27) Amending the Adopted 2015 Operating Budget to transfer funds from Fund 477 Water Town of Shelter Island is SEQRA 1577. Quality Protection, amending the 2015 Capital Budget and Program, and appropriating Lead Agency funds in connection with the Town of Shelter Island Legion Hall and Recreation Center On-Site Sanitary Waste Disposal System Project (CP 8710.329). (Co. Exec.) ENVIRONMENT, PLANNING AND AGRICULTURE Type II Action 6 NYCRR 1578. Amending the 2015 Capital Budget and Program and appropriating funds in connection with 617.5(c) the County Share for participation in Bridge Painting Preventive Maintenance on Various (1)(4)(20)(27) County Bridges (CP 5815, PIN 076086). (Co. Exec.) **ADOPTED WITH C/N 7/28/2015** Type II Action To readjust, compromise, and grant refunds and charge-backs on real property correction of 6 NYCRR 1579. errors by: County Legislature (Control No. 1010-2015). (Co. Exec.) BUDGET AND 617.5(c)(20)(27)FINANCE Authorizing the County Executive to enter into an Intermunicipal Agreement with the Town Type II Action 6 NYCRR 1580. of Brookhaven for the demolition of undesirable, unsafe or uninhabitable structures on 617.5(c) property taken by the County by Tax Deed. (Co. Exec.) WAYS & MEANS (20)(27)Amending the Adopted 2015 Operating Budget to transfer funds from Fund 620- Suffolk Type II Action 6NYCRR 617.5(e)1581. County Ballpark, amending the 2015 Capital Budget and Program, and appropriating funds (1)(2)(20)(25)(27) in connection with improvements to the Suffolk County Ballpark (Bethpage Ballpark), Central Islip (CP 6425). (Co. Exec.) PUBLIC WORKS, TRANSPORTATION AND ENERGY Authorizing the sale, pursuant to Local Law No. 16-1976, of real property acquired under Unlisted Action 1582. Section 46 of the Suffolk County Tax Act Dominic Soranno and Carmela Soranno, his wife (SCTM No. 0600-014.00-01.00-048.000). (Co. Exec.) WAYS & MEANS Authorizing the sale, pursuant to Local Law No. 16-1976, of real property acquired under Unlisted Action 1583. Section 46 of the Suffolk County Tax Act estate of Muriel Knell, Mark S. Eghrari Administrator (SCTM No. 0200-174.00-08.00-010.000). (Co. Exec.) WAYS & MEANS Authorizing the sale, pursuant to Local Law No. 16-1976, of real property acquired under Unlisted Action 1584. Section 46 of the Suffolk County Tax Act Jason Scarth (SCTM No. 0200-294.00-03.00-008.035). (Co. Exec.) WAYS & MEANS Authorizing the sale, pursuant to Local Law No. 16-1976, of real property acquired under Unlisted Action 1585. Section 46 of the Suffolk County Tax Act Joel W. Wyman, Jr. and Dona M. Wyman, his wife (SCTM No. 0400-140.00-01.00-054.000). (Co. Exec.) WAYS & MEANS Authorizing the sale, pursuant to Local Law No. 16-1976, of real property acquired under Unlisted Action 1586. Section 46 of the Suffolk County Tax Act Leroi D. Brown (SCTM No. 0100-102.00-02.00-023.000). (Co. Exec.) WAYS & MEANS

Authorizing the sale, pursuant to Local Law No. 16-1976, of real property acquired under

1587. Section 46 of the Suffolk County Tax Act Michael Toth (SCTM No. 0400-175.00-01.00-

019.001). (Co. Exec.) WAYS & MEANS

Unlisted Action

Unlisted	Action
Cillisted	riction

Authorizing the sale, pursuant to Local Law No. 16-1976, of real property acquired under 1588. Section 46 of the Suffolk County Tax Act Anthony Arson (SCTM No. 0102-022.00-03.00-040.000). (Co. Exec.) WAYS & MEANS

Type II Action 6 NYCRR 617.5(c) (20)(27)

Accepting and appropriating a Grant Sub-Award from the U.S. Department of Agriculture 1589. (USDA)/National Institute of Food and Agriculture (NIFA) for the technical development of an Internet-Based Program entitled "Virtual Chicken: the Digestive System", 100% reimbursed by Federal funds at Suffolk County Community College. (Co. Exec.) EDUCATION AND INFORMATION TECHNOLOGY

Type II Action (20)(27)

To readjust, compromise, and grant refunds and charge-backs on real property correction of 6 NYCRR 617.5(c) 1590. errors by: County Legislature (Control No. 1011-2015). (Co. Exec.) BUDGET AND <u>FINANCE</u>

Type II Action (20)(27)

To readjust, compromise, and grant refunds and chargebacks on correction or errors/County 6 NYCRR 617.5(c) 1591. Treasurer By: County Legislature No. 432. (Co. Exec.) BUDGET AND FINANCE

Type II Action (1)(2)(20)(27)

Appropriating funds in connection with Bulkheading at Various Locations (CP 5375). (Co.

6 NYCRR 617.5(c) 1592. Exec.) PUBLIC WORKS, TRANSPORTATION AND ENERGY

Type II Action

Appropriating funds in connection with Reconstruction of Culverts (CP 5371). (Co. Exec.)

6 NYCRR 617.5(c) 1593. PUBLIC WORKS, TRANSPORTATION AND ENERGY

Type II Action (1)(2)(20)(27)

(1)(2)(20)(27)

Appropriating funds in connection with reconstruction of Shinnecock Canal Locks, Town of 6 NYCRR 617.5(c) 1594. Southampton (CP 5343). (Co. Exec.) PUBLIC WORKS, TRANSPORTATION AND ENERGY

Type II Action (20)(25)(27)

Appropriating funds in connection with Replacement of Dredge Support Equipment (CP 6 NYCRR 617.5(c) 1595. 5201). (Co. Exec.) PUBLIC WORKS, TRANSPORTATION AND ENERGY

Type II Action (1)(2)(20)(27)

Appropriating funds in connection with Construction of Sidewalks on Various County Roads 6 NYCRR 617.5(c) 1596. (CP 5497). (Co. Exec.) PUBLIC WORKS, TRANSPORTATION AND ENERGY

Type II Action 6 NYCRR 617.5(c) (1)(2)(20)(27)

1597 Appropriating funds in connection with Improvements to Environmental Recharge Basins (CP 5072). (Co. Exec.) PUBLIC WORKS, TRANSPORTATION AND ENERGY

NYSDEC is SEORA Lead Agency

Appropriating funds in connection with Dredging of County Waters (CP 5200). (Co. Exec.) 1598. PUBLIC WORKS, TRANSPORTATION AND ENERGY

Appropriating funds in connection with Equipment for Public Works Material Testing Type II Action 6 NYCRR 617.5(c) 1599. Laboratory (CP 5141). (Co. Exec.) PUBLIC WORKS, TRANSPORTATION AND ENERGY (20)(25)(27)

Type II Action (15)(20)(27)

Authorizing use of Indian Island County Park by Birthright of Peconic, Inc., for a Fundraising 6 NYCRR 617.5(c) 1600. Walkathon. (Krupski) PARKS & RECREATION

SEORA Completed by

Appropriating funds in connection with Stormwater Remediation to the Yaphank Lakes and 1601. Carmen's River at CR 21, Main Street/Yaphank-Middle Island Road (CP 8241). (Co. Exec.) SC Reso 11-2011 PUBLIC WORKS, TRANSPORTATION AND ENERGY

Amending the 2015 Adopted Operating Budget to accept and appropriate 100% additional State Aid from the New York State Office of Mental Health to Family Service League, Federation of Organizations and New Horizon Counseling Center. (Co. Exec.) HEALTH

1603. VOID

Completes

Completes SEORA

Type II Action 6 NYCRR

617.5(c)

(20)(27)

Type II Action

Unlisted Action

SEQRA

Type II Action To readjust, compromise, and grant refunds and chargebacks on correction or errors/County 6 NYCRR 617.5(c) 1604. Treasurer by: County Legislature (Control No. 433). (Co. Exec.) <u>BUDGET AND FINANCE</u>

Type II Action 6 NYCRR 617.5(c)1605. Adopting Local Law No. -2015, A Local Law to increase awareness of dry cleaning chemical use. (Hahn) <u>HEALTH</u>

Type II Action
6 NYCRR 617.5(c) 1606. To extend deadline for Tick and Vector-Borne Diseases Task Force to December 31, 2015.
(Schneiderman) HEALTH

1607. Making a SEQRA determination in connection with the proposed Mud Creek Watershed Aquatic Ecosystem Restoration Project, Town of Brookhaven. (Pres. Off.) <u>ENVIRONMENT</u>, <u>PLANNING AND AGRICULTURE</u>

1609. Making a SEQRA determination in connection with the proposed improvements to County Road 12, Oak Street from CR 1, County Line Road to Garfield Avenue, Town of Babylon, Village of Amityville. (Pres. Off.) ENVIRONMENT, PLANNING AND AGRICULTURE

Type II Action
6 NYCRR 617.5(c) 1610. Reappointing Philip Schmitt as a member of the Suffolk County Soil and Water Conservation District. (Krupski) ENVIRONMENT, PLANNING AND AGRICULTURE

Type II Action
6 NYCRR 617.5(c) 1611. Appointing Brian T. Culhane as a member of the Suffolk County Soil and Water
(20)(27) Conservation District. (Krupski) ENVIRONMENT, PLANNING AND AGRICULTURE

Type II Action
6 NYCRR 617.5(c) 1612. Accepting and appropriating funds from the New York State Department of Labor through the Workforce Investment Act (WIA) for the Unemployed Worker Training Program. (Co. Exec.) GOVERNMENT OPERATIONS, PERSONNEL, HOUSING & CONSUMER PROTECTION

1613. Accepting and appropriating federal funding in the amount of \$7,000 from the United States Department of Agriculture, Office of Inspector General, for the Suffolk County Police Department's participation in fraud investigations involving the Supplemental Nutrition Assistance Program (SNAP) with 79.14% support. (Co. Exec.) PUBLIC SAFETY

6 NYCRR 617.5(c) 1614. Accepting and appropriating additional funds for a 100% State funded Summer Youth Employment Program. (Co. Exec.) **ADOPTED ON 7/28/2015**

1615. Authorizing the sale of County-owned real property pursuant to Section 72-h of the General Municipal Law to the Town of Smithtown for Affordable Housing purposes (SCTM No. 0800-034.00-01.00-004.000). (Co. Exec.) <u>GOVERNMENT OPERATIONS</u>, <u>PERSONNEL</u>, <u>HOUSING & CONSUMER PROTECTION</u>

Type II Action (20)(27)

- 6 NYCRR 617.5(c) 1616. Calling a public hearing for the purpose of increasing and improving facilities for Suffolk County Sewer District No. 23 – Coventry Manor (CP 8149). (Co. Exec.) PUBLIC WORKS, TRANSPORTATION AND ENERGY
- $^{1\text{ype II}}_{6\text{ NYCRR }617.5(c)}$ 1617. Calling a public hearing for the purpose of increasing and improving facilities for Suffolk (20)(27)County Sewer District No. 18 – Hauppauge Industrial (CP 8126). (Co. Exec.) PUBLIC WORKS, TRANSPORTATION AND ENERGY
- Type II Action 6 NYCRR 617.5(c) 1618. Authorizing the transfer of eight parcels of County-owned real property pursuant to Article 36 of the Suffolk County Administrative Code to non-profit housing agencies for (20)(27)development as affordable housing for military veterans pursuant to the Housing Our Homeless Heroes Act. (Co. Exec.) GOVERNMENT OPERATIONS, PERSONNEL, **HOUSING & CONSUMER PROTECTION**
- $\frac{\text{Type II Action}}{6 \, \text{NYCRR} \, 617.5(c)} \text{1619. Authorizing a Memorandum of Understanding among the County of Suffolk, the Town of Suffolk is a sufficient of the following the County of Suffolk is a sufficient of of$ Southampton, R Squared INV HB LLC and Canal Properties LLC in connection with County (20)(27)road improvements, Public Benefits, a Maritime Planned Development in Hampton Bays, and transfer of County surplus property. (Co. Exec.) PUBLIC WORKS, TRANSPORTATION AND ENERGY

Type II Action

- 6 NYCRR 617.5(c) 1620. Authorizing transfer of surplus County equipment to Selden Centereach Youth Association. (Muratore) EDUCATION AND INFORMATION TECHNOLOGY
- Type II Action 6 NYCRR 617.5(c)1621. Approving 2015 Funding for a Contract Agency (Babylon Village Youth). (McCaffrey) (20)(27)**BUDGET AND FINANCE**
- Type II Action 6 NYCR 617.5(c) 1622. Authorizing certain technical corrections to Adopted Resolution No. 330-2013. (Co. Exec.) (20)(27)WAYS & MEANS
- Type II Action 6 NYCR 617.5(c) 1623. Authorizing the reconveyance of County-owned real estate pursuant to Section 215, New (20)(27)York State County Law to Alice Cruz Soto a/k/a Alice Soto Rodriguez (SCTM No. 0100-200.00-03.00-045.001). (Gregory) WAYS & MEANS
- Type II Action 6 NYCRR 617.5(4624. Directing the Suffolk County Department of Social Services to establish a helping our (20)(27)veterans (HOV) Lane Program to expedite applications from veterans for financial assistance and support services. (Cilmi) VETERANS AND SENIORS
- Type II Action 6 NYCRR 617.5(c) 1625. Amending Resolution No. 132-2014, creating a Tick Control Advisory Committee. (20)(27)(Schneiderman) PUBLIC WORKS, TRANSPORTATION AND ENERGY
- Type II Action 6 NYCRR 617.5(c) 1626. Authorizing transfer of surplus County Equipment to Bellport Hagerman East Patchogue (20)(25)(27)Alliance. (Browning) EDUCATION AND INFORMATION TECHNOLOGY
- Type II Action 6 NYCRR 617.5(c) 1627. Authorizing transfer of surplus County Equipment to Central Islip Community Patrol. (20)(25)(27) (Martinez) EDUCATION AND INFORMATION TECHNOLOGY
- Type II Action 1628. Authorizing the transfer of a landscaping utility trailer to the Long Island Native Plant 6 NYCRR 617.5(c) (20)(25)(27)Initiative. (Krupski) PARKS & RECREATION

- Type II Action 6 NYCRR 617.5(c) 1629. Authorizing transfer of surplus County equipment to RSVP. (Kennedy) EDUCATION AND INFORMATION TECHNOLOGY
 - Type II Action 6 NYCRR 617.5(d) 630. Authorizing transfer of surplus County equipment to Tri Community and Youth Agency (TRI(20)(25)(27) CYA). (Spencer) EDUCATION AND INFORMATION TECHNOLOGY
- Type II Action 6 NYCRR 617.5(c) 1631. Amending Resolution No. 511-2015, authorizing the sale of one surplus County Para Transit (20)(25)(27) Bus to St. Michaels. (Schneiderman) PUBLIC WORKS, TRANSPORTATION AND ENERGY
- Type II Action 6 NYCRR 617.5(c) 1632. Amending Resolution No. 512-2015, authorizing the sale of one surplus County Para Transit Bus to Camp Soulgrow. (Schneiderman) PUBLIC WORKS, TRANSPORTATION AND ENERGY
- Type II Action 6 NYCRR 617.5(c) 1633. Authorizing the reconveyance of County-owned real estate pursuant to Section 215, New York State County Law to Virgilio Vaden and Mary Jo Vaden, his wife (SCTM No. 0200-032.00-04.00-019.005). (Anker) WAYS & MEANS
- Type II Action
 6 NYCRR 617.5(c) 634. To appoint member to the Teen Pregnancy Advisory Board (Shannon Rigney). (Spencer)
 (20)(27)
 HUMAN SERVICES
- Type II Action
 6 NYCRR 617.5(\$\displays{6}\$635. To appoint member to the Teen Pregnancy Advisory Board (Claudia Delgado). (Spencer)
 (20)(27)
 HUMAN SERVICES
- Type II Action
 6 NYCRR 617.5(4)6:36. Amending the 2015 Capital Budget and Program and appropriating funds in connection with
 Countywide Replacement of Computer Equipment/Infrastructure (CP 1816). (Co. Exec.)
 EDUCATION AND INFORMATION TECHNOLOGY

Village of East

SEORA

Type II Action

- Hampton is SEQRA Lead Agency

 1637. Amending the Adopted 2015 Operating Budget to transfer funds from Fund 477 Water Quality Protection, amending the 2015 Capital Budget and Program, and appropriating funds in connection with Hook Pond Watershed Stormwater Improvements (CP 8240.125/.336). (Co. Exec.) ENVIRONMENT, PLANNING AND AGRICULTURE
- Type II Action
 6 NYCRR
 617.5(c)
 1638. Transferring Assessment Stabilization Reserve Funds to the Capital Fund, amending the
 2015 Operating Budget, amending the 2015 Capital Budget and Program, and appropriating
 funds for improvements to Suffolk County Sewer District No. 2 Tallmadge Woods (CP
 8188). (Co. Exec.) PUBLIC WORKS, TRANSPORTATION AND ENERGY
- Completed by SC Reso No 1083-2011 1639. Authorizing the creation of a blanket utility easement for project Phase 2B for use by selected utility service purveyors at Francis S. Gabreski Airport. (Co. Exec.) <u>ECONOMIC DEVELOPMENT</u>
- 6 NYCRR 617.5(c) 1640. To readjust, compromise, and grant refunds and chargebacks on correction or errors/County Treasurer By: County Legislature No. 434. (Co. Exec.) <u>BUDGET AND FINANCE</u>
- Type II Action
 6 NYCRR 617.5(c) 641. Supporting the Suffolk County Landbank Corporation's application for 2015 NYMS
 (20)(27) Downtown Stabilization Program funds. (Co. Exec.) **ADOPTED WITH C/N 7/28/2015**
- Type II Action
 6 NYCRR 617.5(c) 642. Adopting Local Law No. -2015, A Local Law to amend County regulation of nonnative invasive plant species. (Hahn) ENVIRONMENT, PLANNING AND AGRICULTURE

Type II Action (20)(27)

6 NYCRR 617.5(c) 1643. Adopting Local Law No. -2015, A Local Law to amend Resolution No. 560-2015, A Local Law to regulate "Board Up" businesses in Suffolk County. (Browning) GOVERNMENT OPERATIONS, PERSONNEL, HOUSING & CONSUMER PROTECTION

Type II Action

6 NYCRR 617.5(c) 1644. Creating a School Employment Resource Tour ("SERT") Pilot Program for high school and (20)(27)college seniors. (Anker) GOVERNMENT OPERATIONS, PERSONNEL, HOUSING & CONSUMER PROTECTION

Type II Action (18)(20)(21)(27)

6 NYCRR 617.5(c) 1645. Appropriating funds through the issuance of Sewer District Serial Bonds for the improvements to SD No. 7 – Woodside/Farber expansion (CP 8194). (Browning) PUBLIC WORKS, TRANSPORTATION AND ENERGY

Type II Action

6 NYCRR 617.5(c) 1646. Accepting and appropriating 100% grant funds received from the New York State Division of (20)(27)Criminal Justice Services to the Suffolk County District Attorney's Office, under the Crimes Against Revenue Program. (Co. Exec.) **ADOPTED WITH C/N 7/28/2015**

Type II Action

6 NYCRR 617.5(c) 647. Adopting Local Law No. -2015, A Local Law to revise Suffolk County's Real Property (20)(27)Redemption Process for transfers involving the Suffolk County Landbank Corporation. (Co. Exec.) WAYS & MEANS

Type II Action

6 NYCRR 617.5(c) 1648. Adopting Local Law No. -2015, A Local Law to revise Suffolk County's Hardship Conveyance of property procedure for transfers involving the Suffolk County Landbank Corporation. (Co. Exec.) WAYS & MEANS

Type II Action 6 NYCRR 617.5(c)

(20)(27)

1649. Reappoint member to the Suffolk County Board of Ethics (Linda A. Spahr). (McCaffrey) WAYS & MEANS

Type II Action (18)(20)(21)(27)

6 NYCRR 617.5(c) 650. Accepting grant funds in connection with the 2012-2013 Local Government Efficiency Grant Program to evaluate wastewater operations in Suffolk County. (Co. Exec.) **ADOPTED ON 7/28/2015**

Type II Action 6 NYCRR 617.5(c) (20)(27)

1651. Authorizing a Lease Agreement for use of a portion of County premises located at County Center, 300 Center Drive, Riverhead, New York by Hudson River Healthcare, Inc. (HRHCare). (Co. Exec.) HEALTH

Type II Action 6 NYCRR 617.5(c) (20)(27)

1652. Authorizing certain technical corrections to Adopted Resolution No. 565-2015. (Co. Exec.) **ADOPTED WITH C/N ON 7/28/2015**

Type II Action 6 NYCRR 617.5(c) (18)(20)(27)

1653. Authorizing funds, amending the 2015 Capital Budget and Program and accepting and appropriating Federal and State Aid in connection with an on board origin to destination survey for the Suffolk County Transit Bus System (CP 5655). (Co. Exec.) WORKS, TRANSPORTATION AND ENERGY

Type II Action 6 NYCRR 617.5(c) (20)(25)(27)

1654. Authorizing funds to upgrade the Paratransit Reservation System for the Suffolk County Accessible Transportation (SCAT) Program, amending the 2015 Capital Budget and Program and accepting and appropriating Federal and State Aid (CP 5659). (Co. Exec.) PUBLIC WORKS, TRANSPORTATION AND ENERGY

Type II Action 6 NYCRR 617.5(c) (20)(25)(27)

1655. Authorizing the purchase of 3 Support Vehicles for the Suffolk County DPW/Transportation Division and accepting and appropriating Federal and State Aid and County funds (CP 5658). (Co. Exec.) PUBLIC WORKS, TRANSPORTATION AND ENERGY

Type II Action 6 NYCRR 617.5(c) (1)(2)(4)(20) (27)	1656	. Authorizing an Intermunicipal Agreement with the Town of Southampton to accept funds associated with the strengthening and improvements of CR 80, Montauk Highway, Hampton Bays and amending Resolution No. 305-2015 strengthening and improving County roads (CP 5014). (Co. Exec.) PUBLIC WORKS, TRANSPORTATION AND ENERGY
Type II Action 6 NYCRR 617.5(c) (20)(27)	1657	. Adopting Local Law No2015, A Local Law to clarify affordable housing requirements at developments connecting to a County sewer district. (Calarco) <u>PUBLIC WORKS</u> , <u>TRANSPORTATION AND ENERGY</u>
Type II Action 6 NYCRR 617.5(c) (20)(27)	1658	. Designating the month of October as "Mitochondrial Disease Awareness Month" in Suffolk County. (Spencer) HEALTH
Type II Action 6 NYCRR 617.5(c) (20)(27)	1659	. Establishing the Suffolk County Regional Planning Alliance Program. (Lindsay) ENVIRONMENT, PLANNING AND AGRICULTURE
Unlisted Action/Negative Declaration	1660	. Adopting Local Law No2015, A Local Law authorizing the County Executive to execute agreements for the sale of the John J. Foley Skilled Nursing Facility. (Co. Exec.) <u>HEALTH</u>
Type II Action 6 NYCRR 617.5(c) (20)(27)	1661	. Adopting Local Law No2015, A Local Law to prohibit the sale of personal care products containing microbeads. (Hahn) <u>HEALTH</u>